# **Topaz Solar Farm Conservation Lands Habitat Mitigation and Monitoring Plan**

2016 Annual Report



# North Carrizo Ecological Reserve

California Department of Fish and Wildlife Region 4 1234 E. Shaw Avenue Fresno, CA 93710

June 19, 2017

# Table of Contents

Introductio	n	5
Surveys .		6
Task Rep	porting Requirement	6
Task Stat	tus	7
Task Che	eck List	8
Manageme	nt Plan Task Outline with Results (Section 6 of HMMP)	. 16
6.3 E	Biological Elements: Goals	16
6.3.1	Biological Element: San Joaquin Kit Fox	16
6.3.2	Biological Element: Blunt-nosed Leopard Lizard	18
6.3.3	Biological Element: Giant Kangaroo Rat	18
6.3.4	Biological Element: Listed Fairy Shrimp	20
6.3.5	Biological Element: Nelson's Antelope Squirrel	21
6.3.6	Biological Element: Mountain Plover	21
6.3.7	Biological Element: Burrowing Owl	22
6.3.8	Biological Element: Other Special Status Birds	23
6.3.9	Biological Element: Special Status Amphibians	23
6.3.10	Biological Element: Pronghorn and Tule Elk	23
6.3.11	Biological Element: Rare Plants	25
6.3.12	Biological Element: Habitat Types	26
6.4 N	Management Elements: Goals	28
6.4.1	Management Element: Grazing Program	28
6.4.2	Management Element: Habitat Restoration	30
6.4.3	Management Element: Noxious Weed Control	32
6.4.4	Management Element: Fire Management	34
6.4.5	Management Element: Feral Animal Control	34
6.4.6	Management Element: Predatory Animal Control	35
6.5 N	Maintenance Elements: Goals	35
6.5.1	Maintenance Element: Ranch Roads	35
Ranch	Roads Task 3a: Review ranch road conditions and locations and develop a	
	oad plan	36

CDFW staff used GPS receivers to accurately map all the roads. A ranch road page 15.	lan
for the NCER was finalized in 2015.	36
6.5.2 Maintenance Element: Watering Facilities	36
6.5.3 Maintenance Element: Fences	37
Monitoring Plan Task Outline with Results (Section 7 of HMMP)	37
7.1 General Implementation Monitoring	37
7.2 Biological Monitoring	38
7.3 Management Activities Monitoring	38
7.4 Rangeland Condition Monitoring	38
Adaptive Management (Section 8 of HMMP)	39
8.1 Preserve Land Management Element: Adaptive Management	39
8.1.1 Adaptive management program	39
8.1.2 Performance plan	39
Table of Figures Figure 1. North Carrizo Ecological Reserve	6
Figure 2. San Joaquin kit fox locations on the NCER in 2016. Each shade of colored represents an individual fox.	dot
Figure 3. A San Joaquin kit fox detected by remote camera on the NCER	18
Figure 4. Giant kangaroo rats were detected on cameras in the southeastern portion of NCER.	
Figure 5. Areas of the NCER that had active GKR precincts in 2016	20
Figure 6. Flocks of Mountain Plovers were observed on the NCER in January and February of 2016.	22
Figure 7. Proposed fence construction and retrofitting on the NCER. Green lines indicate fences that were completed by the end of 2014. All fence was removed, installed, or enhanced by 2015. Diagram courtesy of MidAmerican Solar	24
Figure 8. Wildlife friendly 4-strand fence specifications. From the handbook "A Landowner's Guide to Wildlife Friendly Fences" by the Montana Department of Fish Wildlife and Parks (2012)	, 25
Figure 9. Rare plant occurrences on the NCER. Most of the rare plants occur in the southwestern portion of the property.	26
Figure 10. Distribution of yellow starthistle on the NCER.	33
Figure 11. Russian knapweed location on the NCER.	34
Figure 12 One of 10 pronghorn watering troughs installed on the NCER in 2013	37

Figure 13. Collared female elk 9080 locations on the NCER for calendar year 2016 40
Table of Tables
Table 1. HMMP TASK CHECK LIST. A summary of tasks required by the HMMP is
provided, including whether it was conducted in 2016, the persons that conducted each
task, and the persons responsible to make sure the task was completed

# Introduction

The Topaz Solar Farm Project (Project), a 3,510-acre installation of photovoltaic (PV) modules and related facilities was constructed in eastern San Luis Obispo County between 2011 and 2013, becoming fully operational in 2013. Because of Project related impacts to San Joaquin kit fox (Vulpes macrotis mutica), a species listed as threatened under the California Endangered Species Act (CESA), the Project secured incidental take coverage from the California Department of Fish and Wildlife (CDFW) in the form of a State Incidental Take Permit (2081-2011-04-04), executed on September 2, 2011. Incidental Take Permit (ITP) required, in part, the permanent protection and management of 12,168 acres of Habitat Management (HM) lands, also known as "mitigation lands" or "compensation lands". BHE Renewables elected to transfer the lands in fee to CDFW after first recording a Conservation Easement with non-merger language in favor of CDFW. The balance of the HM lands was transferred to CDFW in 2013. The total 12,168 acres will collectively be referred to as the North Carrizo Ecological Reserve (NCER) in this report (Fig. 1). CDFW will formally designate these lands as the North Carrizo Ecological Reserve at some time in the future and the name will be officially changed at that time. The County and U.S. Fish and Wildlife Service (Biological Opinion 81420-2011-F-0625 issued to the Army Corps of Engineers) also required habitat compensation lands to comply with CEQA, the Clean Water Act, and the Federal Endangered Species Act, respectively. The permanent protection of the 12,168 acres also satisfies a portion of the mitigation obligations set forth by these agencies with permitting authority over the Project.

This Annual Report provides information of annual activities and habitat conditions for lands owned and administered by CDFW in 2016. Drought conditions in the northern Carrizo Plain delayed several management activities. The rainfall totals for the 2015-2016 rain year (July1 –June 30) were 6.77 inches on the Carrizo Plain National Monument and 10.2 at the La Panza weather stations. These values are slightly below the rainfall averages for these areas and represent the third rain year in a row of below average rainfall.

As of January 1, 2013, the California Department of Fish and Game (DFG or CDFG) became the California Department of Fish and Wildlife (CDFW). Please note that references to CDFG or DFG in previously referenced documents (including but not limited to the HMMP) are references to CDFW.

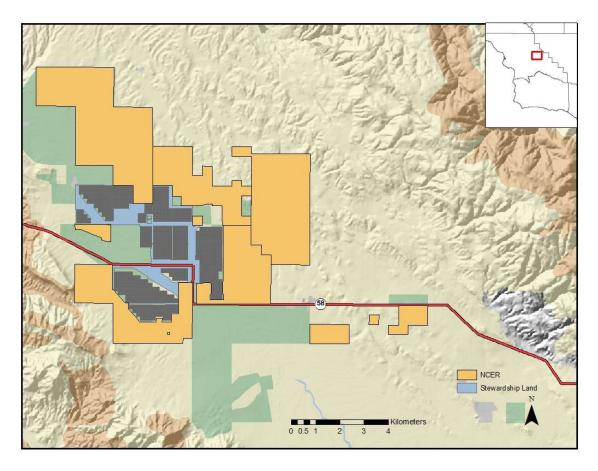


Figure 1. North Carrizo Ecological Reserve.

#### Surveys

CDFW staff visited the NCER lands frequently in 2016 to conduct surveys for wildlife and to maintain and repair infrastructure. CDFW biologists conducted biological surveys throughout the year. Plant surveys were conducted throughout the year and especially in the Spring. During 2016, spotlighting and camera surveys for San Joaquin kit fox were conducted on the property, as well as bird and wildlife surveys.

# **Task Reporting Requirement**

The Topaz Solar Farm's Habitat Mitigation and Monitoring Plan (HMMP) prescribes management goals and tasks for the Preserve lands. One of these tasks is production of this HMMP annual report, as stated in Section 6.1. GM Task 2a, which also prescribes the content of this report:

General Monitoring Task 2a: The Annual Report for the NCER lands shall be written by the CDFW Land Manager and presented to CDFW, USFWS, and the Conservation Groups. All monitoring results from Tasks specified in this HMP shall be supplied to the CDFW Land Manager to be incorporated into the Annual Report. The report shall be prepared to professional standards and sent as a printed

document or electronic documents to CDFW, USFWS, and the Conservation Groups by February 1 of the year following reporting period. Information in the report shall include a discussion of NCER land condition, status of special status species, a residue pattern map showing range condition, results from tasks that require reporting, and a checklist showing completion or status of Task Checklist.

# **Task Status**

Tasks are defined in the Management Plan as follows: "Tasks are the individual projects or work elements which implement the goal and are useful in planning operation and maintenance budgets." (Section 6.2 (7)).

This annual report includes information regarding management tasks. The following task checklist (Table 2) presents each task and whether it was addressed during the reporting period. Following the task checklist, the management plan sections that outline the tasks are provided, abbreviated for convenience. This outline includes results, information, and notes regarding the status of each task. The results, information, and notes are in *boldface italics* within the outline.

# **Task Check List**

Table 1. HMMP TASK CHECK LIST. A summary of tasks required by the HMMP is provided, including whether it was conducted in 2016, the persons that conducted each task, and the persons responsible to make sure the task was completed.

Task	Plan reference	Source element	Task conducted by	Responsible Party	Frequency	Conducted in 2016				
	Biological Elements									
SJKF Task 1a Maintain kit fox habitat	6.3.1	San Joaquin kit fox	Manager Grazing operator	Preserve Manager	Ongoing	Yes				
SJKF Task 2a Coordinate depredation	6.3.1	San Joaquin kit fox	Preserve Manager	Preserve Manager	As needed	N/A				
SJKF Task 3a Inspect escape dens	6.3.1	San Joaquin kit fox	Qualified biologist	Preserve Manager	Three years	N/A				
SJKF Task 3b Repair escape dens	6.3.1	San Joaquin kit fox	Qualified biologist	Preserve Manager	Three years	N/A				
SJKF Task 4a Monitor kit fox	6.3.1	San Joaquin kit fox	Qualified biologist	Preserve Manager	Annual	Yes				
SKJF Task 5a Evaluate kit fox status	6.3.1	San Joaquin kit fox	Qualified biologist	Preserve Manager	Annual	Yes				
BNLL Task 1a Reptile survey	6.3.2	Blunt-nosed leopard lizard	Qualified biologist	Preserve Manager	Five years	N/A <sup>1</sup>				
GKR Task 1a Look for GKR	6.3.3	Giant kangaroo rat	Qualified biologist	Preserve Manager	Annual	Yes				
GKR Task 1b Map GKR	6.3.3	Giant kangaroo rat	Qualified biologist	Preserve Manager	Annual	Yes				

Task	Plan reference	Source element	Task conducted by	Responsible Party	Frequency	Conducted in 2016
GKR Task 2a Discuss in annual report	6.3.3	Giant kangaroo rat	Qualified biologist	Preserve Manager	Annual	Yes
GKR Task 3a Manage grassland	6.3.3	Giant kangaroo rat	Grazing operator	Preserve Manager	Annual	Yes <sup>1</sup>
FS Task 1a Protect fairy shrimp pools	6.3.4	Fairy shrimp	Grazing operator	Preserve Manager	Annual	N/A <sup>3</sup>
AS Task 1a Look for antelope squirrel	6.3.5	Antelope squirrel	Qualified biologist	Preserve Manager	Five years	Yes
MP Task 1a Look for mountain plover	6.3.6	Mountain plover	Qualified biologist	Preserve Manager	Five years	Yes
BUOW Task 1a Maintain burrowing owl habitat	6.3.7	Burrowing owl	Grazing operator	Preserve Manager	Annual	Yes <sup>1</sup>
BUOW Task 2a Look for burrowing owls	6.3.7	Burrowing owl	Qualified biologist	Preserve Manager	Five years	Yes
SSB Task 1a Look for and report special status birds	6.3.8	Special status birds	Qualified biologist	Preserve Manager	Five years	Yes
SSA Task 1a Protect toad pools	6.3.9	Special status amphibian	Preserve Manger/ grazing operator	Preserve Manager	Ongoing	N/A <sup>3</sup>
SSA Task 2a Look for amphibians	6.3.9	Special status amphibian	Qualified biologist	Preserve Manager	Five years	N/A <sup>3</sup>
Pronghorn and Tule Elk Task 1a Fence enhancement and removal	6.3.10	Pronghorn and Tule Elk	Fence contractor	Preserve Manager	Complete in three years	Yes

Task	Plan reference	Source element	Task conducted by	Responsible Party	Frequency	Conducted in 2016
Pronghorn and Tule Elk Task 1b Seed salt bush	6.3.10	Pronghorn and Tule Elk	Seeding contractor	Preserve Manager	Once	Yes
Pronghorn and Tule Elk Task 1c Maintain shrub cover	6.3.10	Pronghorn and Tule Elk	Grazing operator	Preserve Manager	Ongoing	Yes
Pronghorn and Tule Elk Task 1d Allow supplemental feed	6.3.10	Pronghorn and Tule Elk	Pronghorn advocates	Preserve manager	As needed	Yes
Rare Plants Task 1a Identify rare plant populations	6.3.11	Rare plants	Qualified biologist	Preserve Manager	Five years	Yes
Grassland Task 1a Graze grassland per standards	6.3.12	Annual grassland	Grazing operator	Preserve Manager	Annual	N/A <sup>2</sup>
Grassland Task 2a Protect rare plants	6.3.12	Annual grassland	Preserve Manager	Preserve Manager	Ongoing	N/A <sup>2</sup>
Grassland Task 3a Control noxious weeds	6.3.12	Annual grassland	Herbicide applicator	Preserve Manager	Ongoing	Yes
Grassland Task 5a Monitor grassland habitat	6.3.12	Annual grassland	Preserve Manager	Preserve Manager	Annual	Yes
Buckwheat Scrub Task 2a Adjust grazing duration and intensity	6.3.12	Buckwheat scrub	Grazing operator	Preserve Manager	Annual	N/A <sup>2</sup>
Vernal Pool Task 1a Time grazing to protect pools	6.3.12	Vernal pool	Grazing operator	Preserve Manager	Annual	N/A <sup>2</sup>
Vernal Pool Task 1b. Remove exotic aquatic animals	6.3.12	Vernal pool	Qualified biologist	Preserve Manager	Ongoing	N/A³

Task	Plan reference	Source element	Task conducted by	Responsible Party	Frequency	Conducted in 2016
Vernal Pool Task 1c Avoid pesticides	6.3.12	Vernal pool	Preserve Manager	Preserve Manager	Ongoing	N/A <sup>3</sup>
Bunchgrass Task 1a Manage vegetation	6.3.12	Bunchgrass grassland	Grazing operator	Preserve Manager	Annual	No <sup>2</sup>
		Manageme	nt Elements			
Grazing Task 1a. Meet RDM targets	6.4.1	Grazing	Grazing operator	Preserve Manager	Annual	Yes
Grazing Task 1b Predict range condition, adjust stocking rate	6.4.1	Grazing	Grazing operator	Preserve Manager	Annual	Yes <sup>2</sup>
Grazing Task 2a Move salt licks	6.4.1	Grazing	Grazing operator	Preserve manager	Annual	N/A <sup>2</sup>
Grazing Task 3a Fire management	6.4.1	Grazing	Grazing operator	Preserve Manager	Ongoing	Yes
Grazing Task 4a Prevent erosion	6.4.1	Grazing	Grazing operator	Preserve Manager	Annual	Yes
Grazing Task 5a Promote soil stability	6.4.1	Grazing	Grazing operator	Preserve Manager	Annual	Yes
Grazing Task 6a Manage restoration areas	6.4.1	Grazing	Grazing operator	Preserve Manager	Annual	No
Grazing Task 7a Fence construction	6.4.1	Grazing	Contractor	Preserve Manager	As needed	Yes
Grazing Task 8a Corral construction	6.4.1	Grazing	Contractor	Preserve Manager	As needed	N/A

Task	Plan reference	Source element	Task conducted by	Responsible Party	Frequency	Conducted in 2016
Habitat Restoration Task 1a End farming	6.4.2	Habitat restoration	Preserve Manager	Preserve Manager	Once	Completed with no further action neccessary
Habitat Restoration Task 1b Increase native species	6.4.2	Habitat restoration	Grazing operator	Preserve Manager	Annual	N/A
Habitat Restoration Task 2a Seed salt bush	6.4.2	Habitat restoration	Seeding contractor	Preserve Manager	Once	Yes
Habitat Restoration Task 2b Maintain shrub cover	6.4.2	Habitat restoration	Grazing operator	Preserve Manager	Annual	Yes
Habitat Restoration Task 2c Measure salt bush density, remediate if necessary	6.4.2	Habitat restoration	Qualified biologist	Preserve Manager	Five years	N/A
Habitat Restoration Task 3a Conduct vegetation sampling in restoration areas	6.4.2	Habitat restoration	Rangeland manager	Preserve Manager	Annual	No
Habitat Restoration Task 4a Remove fences	6.4.2	Habitat restoration	Contractor	Preserve Manager	Complete within three years	Completed with no further action neccessary
Habitat Restoration Task 5a Enhance fences	6.4.2	Habitat restoration	Contractor	Preserve Manager	Complete within three years	Completed with no further action neccessary
Habitat Restoration Task 6a Allow appropriate research	6.4.2	Habitat restoration	Biologist	Preserve Manager	Ongoing	Yes
Habitat Restoration Task 7a Remove abandoned compounds	6.4.2	Habitat restoration	Contractor	Preserve Manager	Once	Yes
Habitat Restoration Task 8a No trespassing signs	6.4.2	Habitat restoration	Preserve Manager or contractor	Preserve Manager	Ten years	Yes

Task	Plan reference	Source element	Task conducted by	Responsible Party	Frequency	Conducted in 2016		
Habitat Restoration Task 8b Interpretative sign	6.4.2	Habitat restoration	Contractor	Preserve Manager	Fifteen years	No		
Weed Task 1a Weed surveys	6.4.3	Weeds	Qualified biologist	Preserve Manager	Two years	Yes		
Weed Task 1b Control infestations	6.4.3	Weeds	Herbicide applicator	Preserve Manager	As needed	Yes		
Weed Task 1b Mow weeds	6.4.3	Weeds	Contractor		Annual	Yes		
Weed Task 1c Prevent introductions	6.4.3	Weeds	Preserve Manager	Preserve Manager	Ongoing	Yes		
Fire Task 1a Graze to manage fuels	6.4.4	Fire Management	Preserve Manager	Preserve Manager	Annual	N/A <sup>2</sup>		
Fire Task 1b Mow firebreaks	6.4.4	Fire Management	Preserve Manager	Preserve Manager	Annual	N/A		
Feral animal control Task 1a Consult with CDFW	6.4.5	Feral animal control	CDFW/ Federal trapper	Preserve Manager	As needed	N/A		
Predatory Animal Task 1a Consult with CDFW	6.4.5	Predatory animal control	Preserve Manager	Preserve Manager	As needed	N/A		
Maintenance Elements								
Ranch Roads Task 1a Maintain roads	6.5.1	Ranch roads	CDFW/Cont ractor	Preserve Manager	As needed	N/A		
Ranch Roads Task 2a Survey for special status animals	6.5.1	Ranch roads	Qualified biologist	Preserve Manager	As needed	N/A		

Task	Plan reference	Source element	Task conducted by	Responsible Party	Frequency	Conducted in 2016
Ranch Roads Task 2b Protect special status animals	6.5.1	Ranch roads	Contractor	Preserve Manager	As needed	N/A
Ranch roads Task 3a Ranch Road Plan	6.5.5	Ranch roads	Preserve Manager	Preserve Manager	Once	Yes
Water Facilities Task 1a Regular maintenance	6.5.2	Watering facilities	Contractor	Preserve Manager	As needed	Yes
Water Facilities Task 2a Install watering sites	6.5.2	Watering facilities	Contractor	Preserve Manager	As feasible	Yes
Water Facilities Task 3a Pronghorn waterers	6.5.2	Watering facilities	Contractor	Preserve Manager	At least one per year for ten years	Yes
Fence Task 1a Maintain fences	6.5.3	Fences	Contractor	Preserve Manager	Annual	Yes
		Monitor	ring Plan			
General Monitoring Task 1a Complete annual checklist	7.1	General monitoring	Preserve Manager	Preserve Manager	Annual	Yes
General Monitoring Task 2a Annual Report	7.1	General monitoring	Preserve Manager	Preserve Manager	Annual	Yes
General Monitoring Task 2b Annual meeting	7.1	General monitoring	Preserve Manager	Preserve Manager	Annual	No
Rangeland Monitoring Task 1a Rangeland inspection	7.4	Rangeland monitoring	Qualified biologist/ Preserve Manager	Conservation Easement Holder	Annual	Yes
Rangeland Monitoring Task 1b Assess rangeland condition	7.4	Rangeland monitoring	Qualified biologist/ Preserve Manager	Preserve Manager	Annual	Yes

Task	Plan reference	Source element	Task conducted by	Responsible Party	Frequency	Conducted in 2016
		Adaptive M	Ianagement			
Adaptive Management Task 1a Assimilate and report	8.1.1	Adaptive management	Qualified biologist/ Preserve Manager	Preserve Manager/ Conservation Easement Holder	Annual	Yes
Adaptive Management Task 1b Implement approved changes	8.1.1	Adaptive management	Preserve Manager	Preserve Manager	Annual	Yes
Adaptive Management Task 1c	8.1.1	Adaptive management	Preserve Manager	Preserve Manager	Annual	Yes

<sup>&</sup>lt;sup>1</sup> Drought conditions made it not necessary/possible to conduct this task

<sup>&</sup>lt;sup>2</sup> Livestock grazing was not necessary to maintain habitat due to the ongoing drought <sup>3</sup> Drought conditions resulted in no development of vernal pools

# **Management Plan Task Outline with Results (Section 6 of HMMP)**

### **6.3 Biological Elements: Goals**

6.3.1 Biological Element: San Joaquin Kit Fox

**SJKF Goal 1:** Maintain and enhance habitat.

SJKF Task 1a: Implement grazing and vegetation management

Grazing of annual grasses by cattle did not occur on the NCER. Residual dry matter (RDM) levels were within the specified parameters, therefore grazing was not needed to maintain or enhance kit fox habitat on the NCER lands.

**SJKF Goal 2:** Manage the NCER to reduce the impact of predators on San Joaquin kit fox.

SJKF Task 2a: Coordinate appropriate depredation activities when predation of SJKF is shown to need intervention.

No depredation activities were necessary.

**SJKF Goal 3:** Maintain artificial escape dens installed as part of the Topaz Solar Farm applicant proposed measures on the NCER.

SJKF Task 3a: Inspect condition of each escape den pipe, soil cover, and entrance once every three years

This goal does not apply to CDFW as no artificial escape dens were installed on the NCER. Escape dens were installed on the Topaz project and stewardship land in 2013.

Task 3b: If escape dens are not functioning to allow kit fox entrance and exclude larger canids, repair escape den.

This goal does not apply to CDFW as no artificial escape dens were installed on the NCER. Escape dens were installed on Topaz project and stewardship land in 2013.

**SJKF Goal 4:** Monitor the population of San Joaquin kit fox on the NCER.

SJKF Task 4a: Conduct annual monitoring surveys on the NCER to examine presence, population trends, and behavior of San Joaquin kit fox.

In 2016, the Endangered Species Recovery Program (ESRP) continued the kit fox monitoring project around the NCER and Topaz solar site. ESRP staff live-trapped and fitted GPS or VHF collars on kit foxes on the NCER as part of a project investigating kit fox use of the solar facility and adjacent reference sites. Live trapping occurred several times in 2016. By the end of 2016, nine foxes had collars on the solar site and six foxes had collars on the NCER (Fig 2). Predation rates were higher in the NCER than within solar site. Predation was mostly by bobcats but also included coyotes and golden eagles.

Having collared foxes in the matrix of solar and natural lands will provide information on the survival, space use, and den use patterns of these animals. This additional information on foxes using Topaz project and stewardship lands (lands between the solar arrays that are owned and managed by the solar company) will be very beneficial in understanding kit fox use of the California Valley area on a population-level scale.

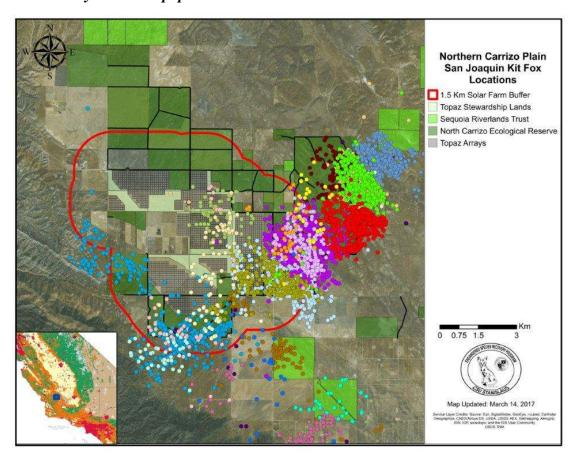


Figure 2. San Joaquin kit fox locations on the NCER in 2016. Each shade of colored dot represents an individual fox.

**SJKF Goal 5:** Evaluate data collected and discuss in relation to SJKF and the management of its habitat.

SJKF Task 5a: Annual Report to include San Joaquin kit fox data collected and discussion.

An average of 1-2 San Joaquin kit foxes were sighted during spotlighting surveys. Kit fox numbers in general have decreased dramatically due to the extended drought in the region. However, in the northern Carrizo where kit foxes are not dependent on giant kangaroo rats, kit fox numbers appear to be stable.

So far the number of foxes detected during spotlighting has not been a good indication of the number of foxes using the property, as evidenced by the live trapping and camera trapping that has occurred concurrently. Standardized

camera trapping was initiated in late 2016 to supplement spotlighting data. Kit foxes were readily detected on remote cameras across some portions of the NCER (Fig. 3).



Figure 3. A San Joaquin kit fox detected by remote camera on the NCER.

# 6.3.2 Biological Element: Blunt-nosed Leopard Lizard

**BNLL Goal 1:** Survey for reptiles on NCER once every five years to inform management decisions.

BNLL Task 1a: Conduct visual inspections on the NCER for reptiles once every five years.

BNLL surveys were not required to be conducted in 2016. Standardized BNLL surveys will be conducted Reserve-wide in 2017.

#### 6.3.3 Biological Element: Giant Kangaroo Rat

**GKR Goal 1:** Preserve and protect giant kangaroo rat populations on the NCER.

GKR Task 1a: Monitor distribution and density of precincts of GKR populations on the NCER annually.

Giant kangaroo rat precincts as well as individuals were observed on the NCER in 2016 in higher numbers than previous years. Biologists from Althouse and Meade did exploratory trapping on and around NCER in an effort to document GKR. Giant kangaroo rats continued to be particularly dense in the extreme southeastern parcels of the NCER (Fig. 5). GKR were also detected on Topaz settlement lands directly east of the NCER. During exploratory live-trapping, GKR were detected near the old Klock house on the NCER (Fig. 5). Individuals were also detected using remote cameras (Fig. 4). The areas where GKR were

detected are circled in yellow in Figure 4 below. Standardized surveys will be conducted in 2017 for GKR precincts. Additional trapping may be used to confirm GKR distribution and activity.



Figure 4. Giant kangaroo rats were detected on cameras in the southeastern portion of the NCER.

GKR Task 1b: Prepare a map of all known localities of listed GKR on the NCER.

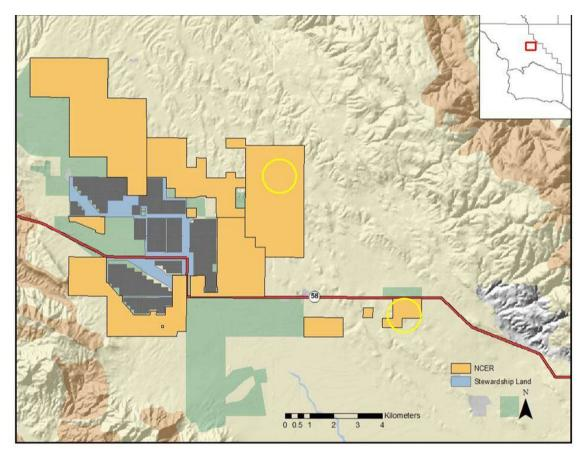


Figure 5. Areas of the NCER that had active GKR precincts in 2016.

**GKR Goal 2:** Evaluate data collected and discuss in relation to GKR and the management of its habitat.

GKR Task 2a: Annual Report.

Many of the precincts observed appeared to be active. Further surveys and exploratory small mammal trapping will be conducted in 2017 in order to resolve current GKR distribution on parcels north of highway 58.

**GKR Goal 3:** Maintain habitat on the NCER in condition appropriate for use by GKR.

GKR Task 3a: Manage vegetation to promote habitat conditions preferred by GKR and other rare grassland species.

No grazing of annual grasses by cattle occurred on the NCER. The range conditions were well below target parameters for GKR on the NCER.

# 6.3.4 Biological Element: Listed Fairy Shrimp

**Fairy Shrimp Goal 1:** Preserve and protect fairy shrimp habitat on the NCER.

FS Task 1a: Control access by livestock to fairy shrimp habitat during wet conditions when standing water is present or soil is saturated.

The vernal pool fairy shrimp (Branchinecta lynchi) is known from numerous vernal pools occurring in the Phase 6 parcels of the NCER (See Figure 1). However, rainfall totals were too low in 2016 to create the favorable ponding conditions needed by these branchiopods. Due to low precipitation and a corresponding lack of vegetative growth, no livestock grazing occurred on the NCER in 2016.

# 6.3.5 Biological Element: Nelson's Antelope Squirrel

**Antelope Squirrel Goal 1:** Monitor the NCER once every five years for the presence of Nelson's antelope squirrel (*Ammospermophilus nelsoni*) colonies.

AS Task 1a: Conduct visual inspections throughout the NCER for Nelson's antelope squirrel colonies.

Standardized Nelson's antelope squirrel surveys were not conducted on parcels owned by CDFW in 2016. Opportunistic surveys were conducted on most of the property but no antelope squirrels were detected. Standardized antelope squirrel surveys will be conducted on the NCER in 2017.

# 6.3.6 Biological Element: Mountain Plover

**Mountain Plover Goal 1:** Monitor the mountain plover wintering population on the NCER.

Mountain Plover Task 1a: Conduct monitoring surveys on the NCER once every five years for mountain plover presence.

Both CDFW staff and staff from Althouse and Meade, Inc. biological consultants detected Mountain Plovers on NCER in January and February, 2016 and observed over 50 birds total (Fig. 6).

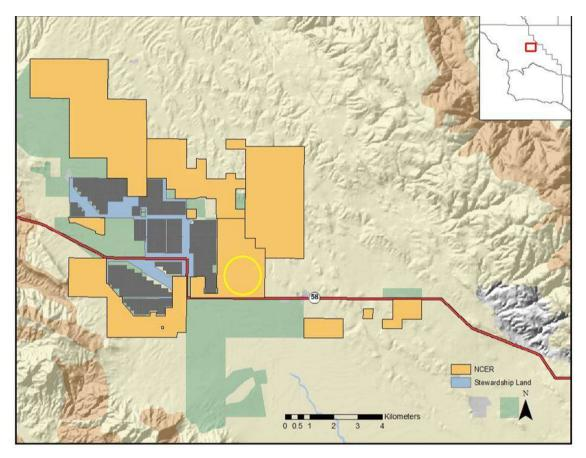


Figure 6. Flocks of Mountain Plovers were observed on the NCER in January and February of 2016.

# 6.3.7 Biological Element: Burrowing Owl

**Burrowing Owl Goal 1:** Maintain upland grassland habitat in appropriate condition for use by burrowing owl.

BUOW Task 1a: Manage vegetation to promote habitat conditions preferred by burrowing owl and other rare species.

Grazing of annual grasses by cattle did not occur on the NCER. Grazing occurred prior to fee title transfer to CDFW. Low precipitation in 2016 resulted in low primary production making vegetation management by cattle grazing unnecessary to maintain appropriate burrowing owl habitat conditions over most of the property.

**Burrowing Owl Goal 2:** Monitor the burrowing owl population on the NCER.

BUOW Task 2a: Conduct surveys of the NCER at five year intervals to determine burrowing owl nesting locations.

Opportunistic burrowing owl surveys were conducted in 2016. Though nesting activity was documented in 2016, no successful reproduction was documented on the NCER. Extensive playback surveys will be instituted during the breeding

season in 2017 in an effort to determine burrowing owls presence and reproductive success on the NCER.

6.3.8 Biological Element: Other Special Status Birds

**Special Status Birds Goal 1:** Monitor use of the NCER by special status birds.

SSB Task 1a: Conduct bird surveys once every five years on the NCER in a manner suitable to detect special status bird species.

Opportunistic special status bird surveys were conducted in 2016. Aside from Burrowing Owls and Mountain Plovers, we observed Golden Eagles, Short-eared Owls, and Loggerhead Shrikes on the property. Standardized bird surveys (point counts) will be initiated in 2017.

6.3.9 Biological Element: Special Status Amphibians

**Special Status Amphibians Goal 1:** Maintain breeding ponds and upland grassland habitat.

SSA Task 1a: Control access by livestock to amphibian breeding ponds during wet conditions when standing water is present or soil is saturated.

Rainfall totals were too low in 2016 to create the favorable ponding conditions needed by special status amphibians. Due to low precipitation and a corresponding lack of vegetative growth, no livestock grazing occurred on the NCER in 2016.

**Special Status Amphibians Goal 2:** Monitor special status amphibian populations on the NCER.

SSA Task 2a: Survey suitable ephemeral aquatic habitat for presence of Western spadefoot toad or other special status amphibians once every five years, or during years with average or above-average rainfall.

Visual and dip-net surveys for special status amphibians were not conducted in 2016 because rainfall totals were too low to create the favorable ponding conditions needed by special status amphibians. A large enough pond occurred on a road near the NCER and spadefoot tadpoles were observed in the pool. The water did not persist long enough for metamorphosis to occur and all of the tadpoles perished.

6.3.10 Biological Element: Pronghorn and Tule Elk

**Pronghorn and Tule Elk Goal 1:** Maintain and enhance habitat for pronghorn and elk on the NCER.

PT Task 1a: Implement fence enhancement and/or removal on the NCER to increase permeability across the landscape.

Fence enhancement and/or removal was completed in 2015. Removed fence included old fence materials and hogwire or field fence. Much of the fence removed was cross fence from the interior portions of the NCER. Enhanced fence included fence that was salvageable and needed maintenance but did not

need full replacement. The majority of this occurred along Bitterwater Road, State Route 58, and in Sections 23 and 26 to the east of Topaz Solar Farms (Fig. 7). A 4-strand, wildlife friendly fence specification was chosen for all new and enhanced fence construction (Fig. 8). All fence work was monitored by Althouse and Meade, Inc. biologists.

A total of 59 pronghorn (13 bucks, 31 does, and 15 fawns) were observed in the North Carrizo herd in 2016. A total of 196 tule elk (36 bulls, 139 cows, and 21 calves) were observed in the North Carrizo herd in 2016. This represents a 31% increase in the pronghorn population and a 13% increase in the elk population on and around the NCER.

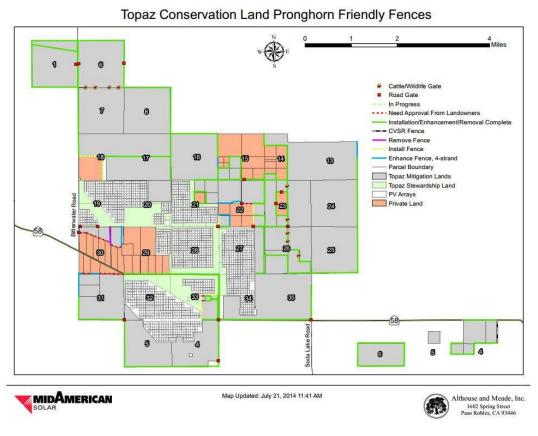


Figure 7. Proposed fence construction and retrofitting on the NCER. Green lines indicate fences that were completed by the end of 2014. All fence was removed, installed, or enhanced by 2015. Diagram courtesy of MidAmerican Solar.




Figure 8. Wildlife friendly 4-strand fence specifications. From the handbook "A Landowner's Guide to Wildlife Friendly Fences" by the Montana Department of Fish, Wildlife and Parks (2012).

PT Task 1b: Seed as per producer's recommendation in patches to produce approximate cover of 5-30 percent within patches.

Seeding of desert saltbush (Atriplex polycarpa) was performed by CDFW on 8 paired plots in 2016. In 2013, CDFW staff identified priority shrub restoration sites on the property. Shrub seeds were purchased in 2013 but conditions were so dry on the property in 2014 and 2015 that seeding activities were postponed until slightly more favorable conditions were present in February 2016. The seeding was unsuccessful as almost no germination of saltbush was detected on the trial plot. A test of the seed viability showed the purchased seed was only 15% viable after being stored for approximately 4 years. More desert saltbush seed was collected from the Carrizo Plain National Monument in December 2016 and will be planted on the NCER in early 2017.

PT Task 1c: Maintain shrub cover in perpetuity at approximately 5 to 30% within patches utilizing grazing management, and restoration activities including reseeding if necessary due to fire, drought or other circumstance.

Existing shrub cover was maintained at current levels. No new shrub areas have been established yet on the NCER.

PT Task 1d: If pronghorn are at risk of starvation due to drought or other natural cause, allow supplementary feed to be placed on the NCER.

Supplemental feeding of pronghorn (Anitlocapra americana) was performed on a limited basis in Spring/Summer 2014. Extreme drought conditions during 2014 coupled with large scale retirement of dryland agricultural lands in the area resulted in low amounts of forb availability for pronghorn. Alfalfa was placed in feeding troughs for pronghorn in areas of the NCER that were close to water sources. Pronghorn did utilize the provided feed. The pronghorn seemed to sustain themselves mostly on low quantities of late season forbs in 2015 and 2016.

# 6.3.11 Biological Element: Rare Plants

**Rare Plant Goal 1:** Investigate the distribution and abundance of rare plants on the NCER.

RP Task 1a: A qualified botanist shall conduct seasonally appropriate surveys for rare plants on the NCER once every five years, or during years with average or above-average rainfall.

Botanical surveys were conducted on the NCER by the CDFW Vegetation Community Mapping Program (VegCAMP) crew in 2013 and 2014. Precipitation levels were very low in 2013 and 2014 and plant germination was correspondingly low. More extensive botanical surveys were performed on the NCER in 2015 and 2016.

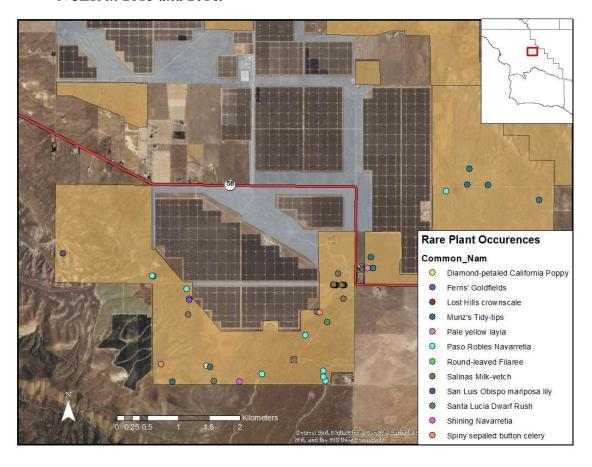


Figure 9. Rare plant occurrences on the NCER. Most of the rare plants occur in the southwestern portion of the property.

# 6.3.12 Biological Element: Habitat Types

#### A. California Annual Grassland

**Grassland Goal 1:** Maintain and enhance grassland habitat in condition appropriate for use by San Joaquin kit fox and other arid grassland species.

Grassland Task 1a: Manage vegetation to promote habitat conditions preferred by San Joaquin kit fox and other arid grassland species.

Due to low precipitation and a corresponding lack of vegetative growth, the standards were met and no active vegetation management was needed this year.

A grazing plan was developed in preparation for future vegetation management actions on the NCER.

**Grassland Goal 2:** Protect rare plant populations on the NCER.

Grassland Task 2a: Install protective fencing, or adjust vegetation management regime as guided by routine monitoring surveys.

Protective fencing and vegetation management adjustments were not necessary because precipitation levels were very low in 2016 and plant germination was correspondingly low. Due to low precipitation and a corresponding lack of vegetative growth, no livestock grazing occurred on the NCER in 2016. A rare plant survey will be performed during a year of average or better rainfall in order to maximize the chances of detecting rare plant species and protective fencing will be installed around sensitive populations as needed.

**Grassland Goal 3:** Minimize presence of noxious weeds on the NCER.

Grassland Task 3a: Implement management strategies to minimize or eliminate populations of noxious weeds on the NCER.

Weed management activities were performed in 2016. Precipitation levels were slightly higher in 2016 and germination of yellow starthistle (Centauria solstitialis) was locally high. We surveyed and mapped the areas of highest infestation. Milestone was used to control yellow starthistle along the roads and near wildlife troughs and tanks. A more substantial effort may be necessary in 2017 to slow the spread of this weed. Russian knapweed (Acroptilon repens) was also discovered in a couple of locations and was treated with herbicide.

**Grassland Goal 4:** Monitor grassland habitat annually throughout the NCER during fall months to ensure RDM targets are met (see Section 7.4).

Due to low rainfall totals for rain year 2015/2016 (and correspondingly low primary production), RDM targets were visually assessed and determined to be well below target values.

**Grassland Goal 5**: Monitor grassland habitat throughout the NCER.

Grassland Task 5a: Conduct vegetation sampling once every five years in grassland areas throughout the NCER.

During the spring of 2016, vegetation sampling and mapping were not performed. These activities are planned for 2017.

#### B. Buckwheat Scrub

**Buckwheat Scrub Goal 1:** Maintain buckwheat scrub in locations where it is naturally occurring.

Buckwheat Scrub Task 1a: Manage grazing to maintain buckwheat scrub habitat.

Some of the mitigation parcels acquired by CDFW in 2013 contained buckwheat scrub habitat. However, low precipitation in 2014- 2016 resulted in low primary

production making vegetation management by cattle grazing unnecessary in areas with buckwheat habitat.

Buckwheat Scrub Task 1b: Adjust grazing duration and intensity to allow recovery of buckwheat scrub. Use residue pattern map in Annual Report to compare aerial extent.

No grazing occurred on the NCER in 2016, including lands that contained buckwheat scrub habitat.

#### C. Vernal Pools

**Vernal Pool Goal 1:** Protect and enhance vernal pool and sag pond habitat for use by rare species and wildlife.

Vernal Pool Task 1a: Restrict grazing impacts on vernal pools during winter and spring breeding seasons for aquatic organisms.

Rainfall totals were too low in 2016 to create the favorable grazing conditions. No grazing occurred on the NCER in 2016.

Vernal Pool Task 1b: Coordinate exotic aquatic species eradication.

Rainfall totals were too low in 2016 to create vernal pools. Therefore, there was no need for aquatic species eradication.

Vernal Pool Task 1c: Protect aquatic habitats by avoiding the use of pesticides on the NCER.

Rainfall totals were too low in 2016 to create vernal pools. Pesticides were not used on the NCER in 2016 in vernal pool habitat.

# D. Bunchgrass Grassland

**Bunchgrass Goal 1:** Increase the distribution and abundance of perennial native bunchgrass.

Bunchgrass Task 1a: Use vegetation management practices that consider the timing of flower and seed production of bunch grasses to avoid damage to the adult plants, maximize reproductive output, and facilitate germination and establishment of new plants.

Perennial native bunchgrass management and restoration was not performed on the NCER in 2016.

# 6.4 Management Elements: Goals

#### 6.4.1 Management Element: Grazing Program

**Grazing Goal 1:** Enhance habitat for endangered, rare, and common species, including pronghorn and tule elk.

Grazing Task 1a: The NCER land manager shall direct the rangeland program to meet RDM targets of 3-8 inch high grassland vegetation for San Joaquin kit fox, and shorter vegetation for giant kangaroo rat and blunt-nosed leopard lizard.

Grazing was not necessary on the NCER in 2016. RDM levels were within the specified parameters.

Grazing Task 1b: Assess grassland condition based on rainfall amounts in the winter and spring.

RDM was visually estimated using methods from the Wildlands Solutions handbook (2008). RDM targets were estimated to be below the minimum target values of 500 pounds per acre due to extreme drought.

**Grazing Goal 2:** Prevent overgrazing at salt licks

Grazing Task 2a: If grazing is occurring, routinely randomize placement of nutrient supplements (salt licks).

Grazing did not occur on the NCER in 2016.

**Grazing Goal 3:** Manage fuel load to minimize risk of fire.

Grazing Task 3a: The NCER land manager shall direct the Grazing Management program to meet fire management goals.

Low precipitation for 2012-2016 as well as prior livestock grazing, resulted in low fire fuel levels on the Preserve lands. Therefore, fire management goals were met.

**Grazing Goal 4:** Provide adequate ground cover to prevent wind and water erosion of soils.

Grazing Task 4a: If RDM monitoring data collected annually in the fall determines any area is less than the RDM target, the NCER manager shall direct the grazing program such that adequate ground cover is maintained to prevent wind and water erosion of soils.

Grazing did not occur on the NCER in 2016 and RDM levels were estimated to be below 500 pounds per acre. However, it was determined that adequate ground cover was present on the NCER to prevent wind and water erosion of soils.

**Grazing Goal 5:** Promote improved soil aggregate stability through increased soil organic matter, roots, and fungal associations.

Grazing Task 5a: This goal is met if minimum RDM targets are met annually. No specific monitoring shall be required for this goal.

The minimum RDM targets were met.

#### Grazing Goal 6: Provide adequate cover to stabilize former croplands.

Grazing Task 6a: Restoration of croplands will require managed grazing that may include no grazing for the first one or two years after cessation of plowing. The

NCER land manager shall ensure appropriate grazing intensity is provided on restoration lands

Grazing did not occur from 2013 to 2016 on the NCER or on retired croplands, therefore, adequate cover was provided to stabilize former croplands.

**Grazing Goal 7:** Fence to protect NCER lands and manage grazing.

Grazing Task 7a: If necessary, fence with wildlife friendly fence, only those areas where fence control is necessary to protect NCER lands or manage vegetation.

Though grazing did not occur from 2013 to 2016, wildlife friendly fence installation was initiated on the NCER in 2013 and continued through 2014. All fencing was completed in 2015. See Section 6.3.10.

**Grazing Goal 8:** Corralling structures as needed to manage livestock on the NCER.

Grazing Task 8a: To facilitate gathering and transportation of livestock, construct the minimum number of corralling structures in appropriate locations near main roads and not near sensitive habitat areas.

Grazing did not occur on the NCER in 2016. Therefore, corrals were not needed.

### 6.4.2 Management Element: Habitat Restoration

**Habitat Restoration Goal 1:** Implement habitat restoration measures designed to convert existing croplands to annual grassland habitat suitable for rare, endangered, and common wildlife and plants of the Carrizo region.

Habitat Restoration Task 1a: End farming on all mitigation lands. Allow natural recovery of grassland habitat.

Farming ceased on the NCER in 2012. No subsequent grazing on those lands has occurred following the cessation of farming.

Habitat Restoration Task 1b: Utilize managed grazing in concert with fencing as needed to promote native plant species growth and inhibit introduced plant species. Conduct grazing as needed to reach RDM targets for restored croplands.

Grazing did not occur on the NCER in 2016. Low precipitation 2012-2016 resulted in little plant production of any kind on the retired croplands and little to no recruitment of introduced plant species. In 2016, RDM values were estimated to be at or below target levels on retired croplands and grazing was not necessary. Grazing will be utilized in the future, if needed, to maintain appropriate RDM levels on restored croplands.

**Habitat Restoration Goal 2:** Create natural vegetation communities that include shrubs suitable as browse and cover for pronghorn.

Habitat Restoration Task 2a: Apply *Atriplex polycarpa, A. spinosa, A. spinifera, A. canescens, Baccharis pilularis, Ericameria linearifolia, and Isocoma menziesii* seed in patches covering 15 to 20 percent of 50 percent of the NCER as per producer's recommendation.

Shrub seeding of Atriplex polycarpa occurred in January and February 2016 on the NCER. Precipitation levels were lower than average in 2016 but there was enough soil moisture to attempt seeding. We established a total of 7 paired pilot plots for seeding the saltbush. We used an ATV harrow to lightly scarify the ground in transects. We then scattered the seed by hand at a rate of 6 pounds/acre. Very little rain occurred after the seeds were sown and we observed no germination of saltbush in 2016. We tested the seed viability for the seeds that we had purchased for this project in 2013 and the viability was approximately 15%. In December 2016, we collected seed of Atriplex polycarpa from plants within the Carrizo Plain National Monument. These seeds will be used for pilot shrub plots again in early 2017. The techniques will be mostly the same but for a higher application rate.

Habitat Restoration Task 2b: Maintain shrub cover at approximately 5 to 30 percent of total cover within shrub patches utilizing grazing management.

Visual estimates indicate that there is currently very little shrub cover on the NCER (perhaps less than 5%). Shrub cover was maintained at those levels in 2016. Though shrub cover was not quantified in 2016, no livestock grazing occurred on the NCER and no net loss of shrub cover was documented. VegCAMP mapped all vegetation types on the NCER in 2013-14, including shrubs. From that survey, a determination of shrub cover density will be made.

Habitat Restoration Task 2c: Every five years, conduct a survey of shrub habitat to determine density of shrub cover.

A survey of shrub habitat did not occur in 2016. VegCAMP mapped all vegetation types on the NCER in 2013-14, including shrubs. From that survey, a determination of shrub cover density will be made.

**Habitat Restoration Goal 3:** Monitor grassland habitat throughout the NCER.

Habitat Restoration Task 3a: Conduct vegetation sampling annually in restoration areas throughout the NCER.

No restoration areas were established in 2016. Below average precipitation from 2012-2015 created inadequate conditions for restoration efforts. Therefore, vegetation sampling was not conducted on the NCER in 2016.

**Habitat Restoration Goal 4:** Remove fences that are not necessary for grazing management.

Habitat Restoration Task 4a: Identify all internal fences on the NCER and determine which fences are essential for vegetation management. Remove non-essential fences within 3 years of the establishment of each Phase.

Completed in 2015.

**Habitat Restoration Goal 5:** Enhance fences for wildlife movement at perimeter and any remaining internal fences on the NCER.

Habitat Restoration Task 5a: Enhance fences within three years.

Completed in 2015.

# Habitat Restoration Goal 6: Research Opportunities

Habitat Restoration Task 6a: Allow appropriate research authorized by CDFW and the USFWS to be conducted on the natural community present on the NCER.

Research on San Joaquin kit fox by ESRP and MidAmerican was begun in December 2014 and continued through 2016.

#### Habitat Restoration Goal 7: Removal of abandoned structures

Habitat Restoration Task 7a: Remove and dispose of abandoned structures, compounds, and debris consistent with County demolition permits and standards.

Removal of abandoned structures began on the NCER in 2012 and was completed in 2013.

# Habitat Restoration Goal 8: Signage

Habitat Restoration Task 8a: Place signage on perimeter fencing at noticing frequency required to designate the NCER as restricted property (as applicable) with no trespassing allowed.

# Signage was ordered and placed on the NCER in 2013 and 2014.

Habitat Restoration Task 8b: If determined appropriate by CDFW, and with approval of the County of San Luis Obispo and the USFWS, place an interpretative sign on the NCER.

An interpretive sign was not placed on the NCER in 2016.

# 6.4.3 Management Element: Noxious Weed Control

#### **Weed Goal 1:** Monitor and control weeds on the NCER.

Weed Task 1a: Conduct weed surveys over the entire NCER once every two years, when possible concurrent with botanical surveys conducted per Rare Plant Task 1a.

Weed surveys were conducted on the NCER in 2016. Even though precipitation levels were low in 2016 and plant germination was correspondingly low, yellow starthistle (Centaurea solstitialis) was found to be thriving in some areas of the reserve. Portions of the starthistle infestation were mapped and treated in 2016 and will be revisited and treated again if necessary in 2017.

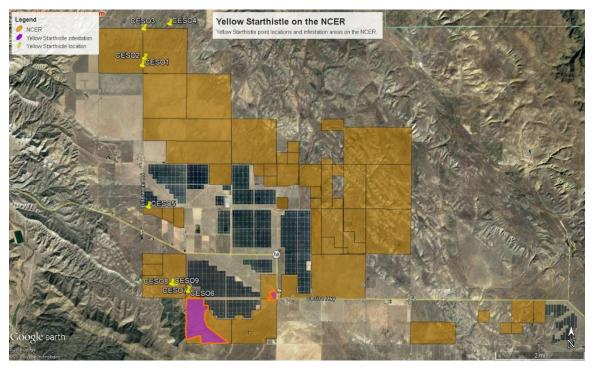


Figure 10. Distribution of yellow starthistle on the NCER.

Weed Task 1b: The Preserve Manager shall implement approved management techniques to control infestations of noxious weeds identified in the Annual Report or otherwise observed on the NCER.

One infestation of Russian knapweed, approximately 0.3 acres in size, was identified in 2013 and treated in 2016. This infestation will be checked in 2017 and treated again if necessary.



Figure 11. Russian knapweed location on the NCER.

Weed Task 1c: Prevent introduction of new weedy species as practicable

Due to low precipitation levels in 2016 as well as the recent cessation of dryland farming activities, the introduction of new weedy species was prevented/minimized in 2016.

#### 6.4.4 Management Element: Fire Management

**Fire Goal 1:** Use grazing to manage fuels and reduce fire hazard potential.

Fire Task 1a: Manage vegetation to promote habitat conditions preferred by San Joaquin kit fox and other arid grassland species, and to reduce fuel load.

Grazing was not necessary on the NCER. RDM targets were estimated to be below 500 pounds per acre, which does not pose an extreme fire hazard.

**Fire Goal 2:** Mow firebreaks to prevent wildfires on the NCER.

Fire Task 2a: As determined necessary by the Preserve Manager, mow firebreaks along public roads or other areas of potential wildfire ignition to prevent wildfires on the NCER.

Firebreaks were not mowed on the NCER. Additionally, firebreaks were not necessary due to the drought and lack of vegetative productivity.

# 6.4.5 Management Element: Feral Animal Control

**Feral Animal Control Goal 1:** Minimize populations of feral animals, such as wild pigs or cats that could result in adverse effects on native wildlife species and habitat.

Feral Animal Control Task 1: If feral animal populations are deemed problematic to proper Preserve land function, the Preserve Manager shall work with CDFW to design and implement a feral animal control program.

#### Feral animal control was not needed on the NCER.

# 6.4.6 Management Element: Predatory Animal Control

**Predatory Animal Control Goal 1:** Minimize populations of predatory animals on the NCER that are deemed a threat to the continued existence of rare and endangered species such as the SJKF.

Predatory Animal Control Task 1a: If predation of rare and endangered species is determined to be a threat to their continued existence and recovery, the NCER land manager shall work with CDFW to design and implement a predatory animal control program.

Predatory animal control was not needed on the NCER. Data from the previous San Joaquin kit fox collaring study indicated that predation of kit foxes by bobcats occurred but not to an excessive degree. Also in 2016, limited potential predation of kit foxes by Golden eagles occurred. However, predatory animal control is not necessary in the area at this time.

#### 6.5 Maintenance Elements: Goals

#### 6.5.1 Maintenance Element: Ranch Roads

Ranch Roads Goal 1: Maintain roads as necessary for management access.

Ranch Roads Task 1a: Use a road grader or other implement to maintain existing ranch roads in good working condition.

Road maintenance actions did occur on the NCER in 2016 in the form of mowing. Lack of substantial rainfall combined with low usage made road grading unnecessary.

Ranch Roads Goal 2: Protect special status animal species from road maintenance operations.

Ranch Roads Task 2a: If road grading operations will consistently disturb more than six inches of ranch road bed depth, a qualified biologist familiar with all of the special status animal species in the NCER land shall survey the roadway work area immediately prior to maintenance using heavy equipment.

# Roads were surveyed prior to mowing.

Ranch Roads Task 2b: If special status animal species are found in or near the work area, or are suspected to have the potential to enter the work area and be at risk, work will be postponed or suspended until such time as the work will have no potential to affect rare species.

No work suspension was necessary during road mowing activities.

# Ranch Roads Goal 3: Develop ranch road plan

Ranch Roads Task 3a: Review ranch road conditions and locations and develop a ranch road plan.

CDFW staff used GPS receivers to accurately map all the roads. A ranch road plan for the NCER was finalized in 2015.

# 6.5.2 Maintenance Element: Watering Facilities

Watering Facilities Goal 1: Maintain watering facilities by regular inspections of equipment, pipes, and troughs, and repair as needed.

Watering Facilities Task 1a: NCER land manager will conduct regular inspections and repairs to watering facilities, as needed, as part of the on-going managed grazing operation.

Watering facilities on the NCER were inspected regularly in 2016. The expansion of watering infrastructure is expected to occur prior to the commencement of livestock grazing on the NCER.

# Watering Facilities Goal 2: Installation of watering sites.

Watering Facilities Task 2a: Where allowed and appropriate develop new wells and water sources and install watering facilities usable by livestock, elk, and antelope. Proposed density is one per square mile.

A total of 10 watering sites were installed across the NCER in 2013 primarily to provide water for pronghorn. All of the troughs were built as shallow, ground water troughs which make water available to all wildlife species. These troughs were maintained as needed during 2016. Location for permanent water sources were identified in 2015 with installation of watering facilities planned for 2018.

#### **Watering Facilities Goal 3:** Improve watering sites for pronghorn antelope.

Watering Facilities Task 3a: Where practical, and on flat ground, install ground level water troughs near existing troughs using piping that provides water to ground level troughs when livestock troughs are turned off.

A total of 10 pronghorn troughs were installed across the NCER in 2013 and maintained throughout 2016 (Fig.9). Water for the tanks which supplied the troughs has been provided by BHE Renewables. Species seen or known to have used the troughs include tule elk, pronghorn, black-tailed jackrabbit, and numerous bird species.



Figure 12. One of 10 pronghorn watering troughs installed on the NCER in 2013.

#### 6.5.3 Maintenance Element: Fences

# **Fence Goal 1:** Maintain perimeter fencing of the NCER.

Fence Task 1a: Inspect and repair annually to maintain fences on the NCER land identified as essential for conservation management.

Perimeter fencing was installed or enhanced on the NCER from 2012 to 2015. Fencing was maintained in 2016.

# **Monitoring Plan Task Outline with Results (Section 7 of HMMP)**

# 7.1 General Implementation Monitoring

**General Monitoring Goal 1:** Conduct annual monitoring of the NCER.

General Monitoring Task 1: Utilize the Management Plan Task List for annual inspections to determine if required tasks have been completed. Review task list and note status of all tasks for the year. Include completed checklist in Annual Report.

Inspection of the Management Plan Task List occurred in 2016. The updated task list is included in this report as Table 1.

General Monitoring Goal 2: Produce an Annual Report for the NCER.

General Monitoring Task 2a: Write Annual Report for the NCER.

This report is the annual reporting of all activities conducted through December 2016 on the NCER. This report will be provided to the Permittee, Army Corps of Engineers, U.S. Fish and Wildlife Service, and San Luis Obispo County as well as any other interested parties. The Annual Report will also be available to the public on the CDFW website.

General Monitoring Task 2b: Conduct an annual meeting at the NCER that includes representatives from USFWS to review Annual Report and status of the NCER.

This is the fourth Annual Report for this property. A meeting will be scheduled with the appropriate parties for 2017.

# 7.2 Biological Monitoring

Biological resource monitoring tasks are described above in the Biological Elements section of this report. Biological monitoring tasks shall be accomplished as described in each Task, and results shall be included in the Annual Report.

# 7.3 Management Activities Monitoring

Monitoring will be conducted as specified in those tasks: ranch roads, watering facilities, and fences. No additional tasks are required.

#### 7.4 Rangeland Condition Monitoring

**Rangeland Monitoring Goal 1:** Provide rangeland condition information for evaluation of grazing activity.

Rangeland Monitoring Task 1a: A qualified biologist shall conduct annual site inspections over the entire NCER to assess habitat condition.

Rangeland condition was assessed qualitatively using visual estimation of RDM as described in the Wildlands Solutions handbook (2008). In the event that larger amounts of precipitation and primary productivity occur in 2017, RDM will be assessed both quantitatively and qualitatively.

Rangeland Monitoring Task 1b: Assess NCER habitat condition based on rainfall amounts in the winter and spring, and habitat biomass in the spring. Adjust stocking rates as appropriate to meet fall RDM goals.

Habitat condition was assessed in 2016. Rainfall amounts were extremely low leading to low levels of biomass on the NCER. There were no cattle turned out on the NCER in 2016 and as fall RDM goals were met in the absence of grazing.

# **Adaptive Management (Section 8 of HMMP)**

# 8.1 Preserve Land Management Element: Adaptive Management

# 8.1.1 Adaptive management program

The purpose of an adaptive management program is to integrate management and monitoring to facilitate progress toward the biological goals and objectives of the NCER. Adaptive management provides flexibility to managers so that unforeseen or unusual events, conditions, or circumstances can be quickly addressed and the goals of protecting and promoting species that are the reason for the NCER are fulfilled.

# 8.1.2 Performance plan

**Adaptive Management Goal 1:** Utilize information generated on the NCER and the best scientific information to adjust NCER land management to the benefit of rare native species.

Adaptive Management Task 1a: Preserve Manager and the Conservation Easement Holder shall review available information from monitoring tasks and studies conducted on the NCER and in the Carrizo Plain, along with pertinent scientific information regarding species and habitats on the NCER. Make recommendations in the Annual Plan for review by CDFW, the USFWS, and the County of San Luis Obispo, if modifications to Management Plan would improve management for rare species on the NCER. Conservation Easement Holder to provide information from monitoring tasks, and to review adaptive management recommendations.

Continued kit fox habitat use data obtained from current and future studies will provide a feedback loop that will ideally allow CDFW biologists to fine tune the grazing of NCER to suit listed species such as kit fox and burrowing owl. Another component of adaptive management that will be invaluable will be the thorough mapping of vegetation communities on NCER by VegCAMP. Additionally, CDFW placed GPS collars on tule elk in 2015 in order to help guide adaptive management. Plans are moving forward to place GPS collars on pronghorn in 2017.

Adaptive Management Task 1b: If concurrence from all reviewing agencies is obtained for recommended changes in management on the NCER, implement changes.

Analyses of data collected from GPS collars on tule elk from 2005 to 2007 indicated that the elk preferentially used the former Klock property CRP (Conservation Reserve Program) lands. CRP lands are generally rangelands that are left ungrazed for a prescribed length of time. The results of the above studies were used to inform the decision to honor the existing CRP contract with the USDA on the former Klock property for the remaining 7 years of the contract. CDFW placed GPS collars on tule elk in 2015 in order to track elk usage of the

Google Earth

property and help guide adaptive management. Data from this current project has also shown heavy elk use of the NCER, including the Klock unit (Fig. 10).

Figure 13. Collared female elk 9080 locations on the NCER for calendar year 2016.

Adaptive Management Task 1c: If new information or conditions arise that require additional tasks, or changes in tasks, or if additional goals are developed through the adaptive management process, revise the Management Plan, and submit to County of San Luis Obispo, USFWS, and CDFW for review and approval of changes.

While kit fox are the primary focus for management actions, the County's EIR prepared for this project also identified the need to mitigate impacts for several other species, including tule elk and pronghorn, both of which prefer taller vegetative structure. As per the approved HMMP, longer term mitigation for these species includes revegetating the NCER with native shrubs, which will not become established for several years. For these reasons, CDFW requested the amendment of the HMMP to allow the Klock CRP contract to be honored for its specified duration which ends on September 30, 2017. During that time, CDFW will continue to monitor kit fox use of the parcel. CDFW placed GPS collars on tule elk in 2015 in order to help guide adaptive management. Additionally, 5 adult pronghorn will be collared in the area in 2017 to gain information on their habitat use, reproduction and movement patterns in the area.