## **Vegetation Classification of Alliances and** Associations in Marin County, California



By Jennifer Buck-Diaz, Kendra Sikes, and Julie M. Evens California Native Plant Society, Vegetation Program 2707 K Street, Suite 1 Sacramento, CA 95816

> A Report to: Tamalpais Lands Collaborative (One Tam)



California Native Plant Society











#### Photos on Cover:

**Top Left**: *Bolboschoenus maritimus* Alliance at Santa Venetia marsh (photo by Brittany Burnett)

**Top Right**: *Arctostaphylos montana* Association in the foreground and *Hesperocyparis sargentii* in the distance on Carson Ridge (photo by Julie Evens) **Bottom**: *Sequoia sempervirens* Alliance (photo by MMWD staff)

### Acknowledgements

This vegetation classification report represents the hard work of many people and organizations. Special acknowledgements are offered to funders, project advisors, field staff, and data analysts. We apologize if we missed thanking anyone who helped with this complex effort!

#### Funding for the classification effort was provided by:

Golden Gate National Parks Conservancy Tamalpais Lands Collaborative (One Tam) California Department of Fish and Wildlife (in-kind) United States National Park Service Marin Municipal Water District Marin County Parks California Department (Dept.) of Parks and Recreation (in-kind)

#### Field/Office Staff and Data Analysts in 2018 – 2021:

Sam Abercrombie Shelly Benson Rachelle Boul Jennifer Buck-Diaz Brittany Burnett Lisa Cotterman Julie Evens Danny Franco Kelsey Guest Kass Green David Greenberger Anne Hepburn Diana Hickson Todd Keeler-Wolf Patrick McIntyre John Menke Jaime Ratchford Kendra Sikes Zac Stanley Vanessa Stevens Mark Tukman Savannah Vu Eric Wrubel

#### Marin County Vegetation Classification and Mapping Collaborators:

- Aerial Information Systems, Inc. Audubon Canyon Ranch California Department of Fish and Wildlife California Dept. of Parks and Recreation California Native Plant Society (CNPS) Consortium of California Herbaria County of Marin Golden Gate National Parks Conservancy Golden Gate National Recreation Area Greater Farallones Association **Greater Farallones National Marine** Sanctuarv Kass Green and Associates Marin Agricultural Land Trust Marin Chapter of CNPS Marin County Parks
- Marin County Resource Conservation District Marin Municipal Water District National Oceanic and Atmospheric Administration NatureServe Point Blue Conservation Science **Point Reyes National Seashore** Quantum Spatial San Francisco Bay Area Network of National Parks San Francisco Bay National Estuarine **Research Reserve** Sonoma County Agricultural Preservation & **Open Space District Tamalpais Lands Collaborative Tukman Geospatial LLC**

### Abstract

This report describes approximately 110 alliances and 280 associations that occur in Marin County, California, comprising the most comprehensive local vegetation classification to date. The vegetation types were defined using a standardized classification approach consistent with the Survey of California Vegetation (SCV) and the United States National Vegetation Classification (USNVC) system. This floristic classification forms the basis for an integrated, countywide vegetation map supported through a collaboration by Golden Gate National Parks Conservancy, National Park Service, Tukman Geospatial LLC, and other partners of the Marin Countywide Vegetation Map and Landscape Database Project. Vegetation ecologists from the California Native Plant Society analyzed species data from 6,407 field surveys collected between 1992 and 2019. The data included 255 new surveys collected in 2018 and 2019 through funding provided specifically for this classification effort. Additional surveys were compiled for the analysis from previous sampling efforts in Marin (2,966) and from adjacent counties (3,186) to provide a broader, regional understanding. A total of 26 tree-overstory, 29 shrubland, 53 herbaceous and 2 sparsely vegetated alliances are described, with 79 tree-overstory, 72 shrubland, 127 herbaceous and 3 sparsely vegetated associations.

The report results include summary tables of county-wide classification results including a count of surveys by alliance. Appendices include a floristic key of vegetation types, a table of vegetation types nested within the USNVC hierarchy, and descriptions of each vegetation alliance and association. The descriptions contain stand tables which summarize structural and species cover data for each type; stand tables serve as a reference for the county-wide expression of vegetation, as well as plant palettes for future restoration efforts.

## Contents

Acknowledgementsi
Abstractii
Introduction1
Methods4
Data Collection4
Data Analysis and Classification5
Results8
Data Compilation8
Classification11
Discussion16
References18
Appendix A GlossaryA - 1
Appendix B Vegetation Classification TablesB - 1
Appendix C Vegetation Field Key for Marin VegetationC - 1
Appendix D Vegetation DescriptionsD - 1

## Figures

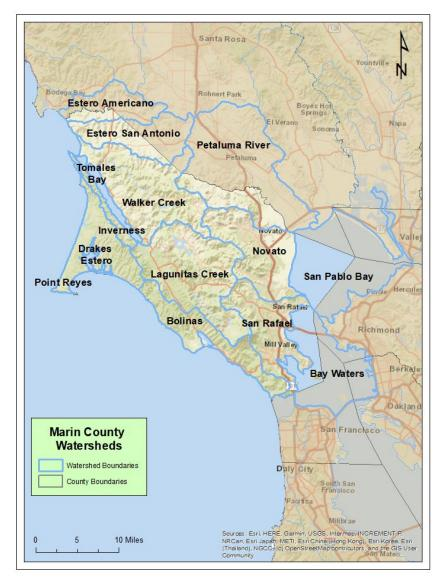
Figure 1. Fourteen watershed units as defined by CalWater (2004) in Marin	
County.	1
Figure 2. Locations of rapid assessment and relevé survey points in Marin	
County	9
Figure 3. Locations of survey points in four Bay Area counties	

## Tables

<b>Table 1.</b> The levels of the USNVC hierarchy for natural vegetation.
<b>Table 2.</b> Compilation of vegetation classification samples by focal area and entity
within Marin County
<b>Table 3.</b> Alliance list with sample size for surveys collected in Marin County,
California. An asterisk (*) denotes alliances that are likely present or known to be
present but do not have classification surveys in the County
Table 4. Alliances and associations with surveys in Marin County         B - Error!
Bookmark not defined.
Table 5. Vegetation classification at the Alliance level organized within the
current USNVC hierarchy for Marin County

## Introduction

Marin County encompasses more than half a million acres of diverse plant community assemblages representing a varied set of habitats including redwood groves, Douglasfir forests, oak woodlands, willow and alder riparian stringers, chaparral, coastal and dune scrub, freshwater and brackish marshes, and tidal marshes. The county is bounded by the Pacific Ocean to the west, with San Pablo and San Francisco Bay to the east, encompassing a topographically and geologically diverse environment. Figure 1 illustrates the county boundary with fourteen watershed units used to divide the county into regions (CalWater 2004).



**Figure 1.** Fourteen watershed units as defined by CalWater (2004) in Marin County. These units divide the county into regions and are noted as sample locations in the vegetation descriptions.

From the narrow sandy beaches of the coastline to the complex estuaries of Bolinas Lagoon and Drakes Estero, vegetation patterns are on display where plant species sort out according to inundation, salinity, and overall ecological setting. The Point Reyes peninsula and Tomales Bay provide the most extensive dunes of the county, supporting a rich mix of low annuals, perennials, and shrubs forming linear patterns of dune mat and coastal scrub communities, depending on proximity to the coast, soil texture and other factors. Long ridges point toward the San Francisco Bay with Mount Tamalpais rising as the highest point in the county. Numerous local creeks and tributaries cut deep canyons and long valleys, while the San Andreas Fault bisects the county, contributing to the diversity of geologic substrates. A dizzying mix of sedimentary shales and sandstones, igneous intrusions of chert, and metamorphosed serpentine are common on the eastern side of the fault, while west of the fault line granite and recent marine sand deposits are found (Howell 1970). Frequent landslides due to steep terrain, moderate rainfall, and loamy soils allow for rocky bluffs and outcrops supporting patches of sparse specialized vegetation.

The typical Mediterranean climate of warm dry summers and cool rainy winters is moderated by the Pacific Ocean and fog. Rainfall averages vary across the county (45 – 114 cm, or 18 – 45 inches) with a strong difference between the humid coastal belt of redwood and Douglas-fir forests and the drier inland portions of grasslands, oak savannah / woodlands, and rocky chaparral. The intersection of varying climate, topography, geologic substrate, and soil formation help to create the stunning diversity of types described in this document (Howell 1970).

In 2018, a collaborative group of agencies and partners formed the Marin Countywide Vegetation Map and Landscape Database Project initiated by the Tamalpais Lands Collaborative (One Tam) to map the county's topography, physical and biotic features, and diverse plant communities. The foundation for the map is the standard vegetation classification approach supported by the California Native Plant Society Vegetation Program (CNPS) and the California Department of Fish and Wildlife's (CDFW) Vegetation Classification and Mapping Program (VegCAMP). This report summarizes the methods and results of the classification effort completed by CNPS and vetted by VegCAMP and NatureServe ecologists, to describe the vegetation types found across Marin County.

CNPS uses an integrated set of steps for classification compliant with *A Manual of California Vegetation* (CNPS 2020) and the United States National Vegetation Classification System (FGDC 2008). A floristic key and descriptions of the vegetation for Marin County are included herein, as well as a table showing the hierarchical relationship of the full local classification to the United States National Vegetation Classification (USNVC). The USNVC hierarchy is composed of eight levels, organized into three upper, three middle, and two lower levels as shown below in Table 1.

Level	Example
Upper	
Level 1 - Formation Class	Forest & Woodland
Level 2 - Formation Subclass	Temperate & Boreal Forest & Woodland
Level 3 - Formation	Cool Temperate Forest & Woodland
Middle	
Level 4 - Division	Vancouverian Forest & Woodland
Level 5 - Macrogroup	Vancouverian Coastal Rainforest
Level 6 - Group	Californian Coastal Redwood Forest
Lower	
Level 7 - Alliance	Sequoia sempervirens Forest & Woodland Alliance
Level 8 - Association	Sequoia sempervirens – Notholithocarpus
	densiflorus / Vaccinium ovatum Association

**Table 1.** The levels of the USNVC hierarchy for natural vegetation.

The Marin County classification defines vegetation at the two finest levels, alliance and association. The alliance is defined by plant species composition, habitat conditions, physiognomy, and diagnostic species; at least one of the diagnostic species is typically found in the uppermost or dominant stratum (Jennings et al. 2009). The association is the most detailed classification level and reflects more specific characteristics of vegetation such as finer-level differences in species composition, topography, soils, substrate, climate, hydrology, and disturbance regime (FGDC 2008). Associations often recognize two or more diagnostic species found in different vegetation layers (Sawyer et al. 2009).

While this document represents the most comprehensive vegetation classification of Marin County to date, further refinement of types is expected with additional site-specific data collection and analyses from the greater Bay Area region as well as future changes to vegetation due to disturbance (e.g., fire, drought, and climate change), and natural successional shifts that occur across the landscape over time.

## Methods

#### **Data Collection**

CNPS, Golden Gate National Parks Conservancy (Parks Conservancy), and Tukman Geospatial LLC initially compiled available vegetation datasets from previous sampling, classification, and mapping efforts. CNPS, CDFW, and the mapping team drafted a preliminary list of classification and mapping units, and many agency partners assisted in refining this preliminary list. Then we identified specific vegetation types that needed further representation in classification surveys, and agency partners helped identify locations and provide land access for sampling. Parks Conservancy project manager (Danny Franco) additionally coordinated land access, which assisted in spatially expanding the sampling effort on public and private lands.

Parks Conservancy field staff (namely, Brittany Burnett and Sam Abercrombie) and field coordinator (Shelly Benson) sampled vegetation across the summer-fall of 2018 and spring-summer of 2019. They focused on types that were either underrepresented in past efforts or relatively uncommon in Marin County. Staff were guided by a preliminary sample allocation by Tukman Geospatial LLC, though they also opportunistically sampled priority vegetation types during peak plant phenology with oversight from the field coordinator, especially for herbaceous types sampled in 2019.

Parks Conservancy staff and contractors used the CNPS-CDFW Combined Vegetation Rapid Assessment and Relevé protocol for sampling (see <u>https://www.cnps.org/plant-</u> <u>science/field-protocols-guidelines</u> for copies of the field form and protocol) after being trained by CNPS staff. Protocols comply with state and national standards as defined by the Survey of California Vegetation (SCV; VegCAMP 2020) and the US National Vegetation Classification (USNVC 2019) and are dependent on the recognition of a *stand* as the basic physical unit of vegetation in a landscape. A stand has both compositional and structural integrity. Compositional integrity is defined as similarity in species composition and relative cover; structural integrity refers to general regularity in the horizontal and vertical spacing of plant species as a result of topography, soils, geology, climate, slope, exposure, and site or disturbance history. A stand has no set size and may represent patterns as small as zones within a vernal pool, or quite expansive patches, such as a Douglas-fir forest occupying several hundred acres.

The survey data included the date of sampling, GPS location, environmental characteristics of the sampled stands, vegetation layer information, site history, and the field-assessed vegetation type. Additionally, four digital photos were taken in the cardinal directions at the GPS point for each survey location, using digital cameras having a minimum of 8-megapixel resolution. Complete species lists were recorded for

plot-based relevé surveys, while the most dominant and/or characteristic species were recorded for stand-based Rapid Assessment (RA) surveys. Percent cover estimates were recorded for all species listed in relevés and RAs. All data were recorded on paper field forms; spatial information and a subset of the data included on the forms were captured on GPS-enabled devices running ESRI's Collector application. Spatial data were stored in a geodatabase feature class. Survey data from field forms and field devices were entered into a standardized Microsoft Access database and were quality-controlled for accuracy.

#### **Analysis and Classification**

Vegetation RA and relevé data were analyzed by CNPS in 2019 for tree and shrub types and in 2020 for herbaceous types. Prior to analysis, scientific names of all taxa were first converted to standard alpha-numeric codes used by the PLANTS Database (USDA NRCS 2020). A prefix of "2" was applied to codes for taxa recognized by the Jepson eFlora (Jepson Flora Project 2020) or A Manual of California Vegetation (CNPS 2020), but not the PLANTS Database. General life forms, such as moss and lichen, also have codes beginning with the number 2 (e.g., 2MOSS). Abundance (cover) values for all taxa were converted to seven different classes using the following modified Braun-Blanquet (1932) cover categories: 1=<1%, 2=1-5%, 3=>5-15%, 4=>15-25%, 5=>25-50%, 6=>50-75%, 7=>75%. The data were then screened for outliers using the Sorensen (Bray-Curtis) Distance Measure, and taxa that occur in a small number of plots (i.e., less than 6 plots) were removed to generate additional plot-by-species matrices with lower coefficients of variation for species (typically <200%) and to minimize chaining.

CNPS analyzed the species cover data using PC-Ord and R software (McCune and Mefford 2006, R Core Team 2013). The cluster analysis used the Sorensen Distance Measure and Flexible Beta Linkage method at -0.25 (McCune and Grace 2002). Using this method of agglomerative clustering, surveys were grouped together based on similarities in species composition and abundance (McCune and Mefford 1997). For both the woody and herbaceous analyses, CNPS conducted an initial cluster analysis including all surveys in the available dataset. The initial cluster analysis was performed to partition the dataset into manageable subsets. Outlier and cluster analyses were conducted on each subset and indicator species analysis (ISA) was used to select cluster group levels for classification analysis. ISA produced indicator values for each species across different cluster group levels (ranging from 2 to 46), testing for statistical significance using a quantitative/binary response with 4999 randomizations (Dufrêne and Legendre 1997). The cluster group levels that had relatively high numbers of

significant indicators and relatively low overall mean p-values were chosen for the final evaluation of the community classification (McCune and Grace 2002).

During the classification process, samples were partitioned into groups based on cluster membership. Membership rules for assigning samples to Alliance and an Association (if possible) were defined primarily by species constancy and abundance; however, pre-existing classifications and floras were consulted to define analogous/similar types. Each sample was evaluated for consistency within a group, and samples that were misclassified in the cluster analysis were reclassified based on the membership rules. The resulting floristic classification is compliant with *A Manual of California Vegetation* (CNPS 2020) and the USNVC (FGDC 2008, USNVC 2019). The most specific vegetation type, the association, is defined by a group of samples that have similar dominant and/or characteristic species in the overstory as well as other important or indicator species, whereby these species are distinctive for a particular environmental setting. A set of similar associations is grouped hierarchically to the next higher level in the classification, the alliance. These are grouped sequentially into the group, macrogroup, division, and upwards through the formation, sub-class, and class levels.

A summary of the analysis and classification process is provided in the following steps:

- 1. Import a plot-by-species matrix into PC-Ord with percent cover values of plants converted into Braun-Blanquet cover classes
- Run summary statistics on the complete dataset and remove taxa occurring in < 2, 3, etc. surveys. Determine the coefficient of variation (CV), and species and plot outliers for each output. Use an output with a CV less than 200%, if possible
- 3. Decide on an output from step 2 and remove plot and species outliers greater than 3 standard deviations from the mean, using Sorensen Distance Measure
- 4. Run cluster analysis on the chosen output to determine the arrangement of samples based on species abundance and presence
- 5. Based on cluster group results in step 4, break the dataset up into smaller units for subsequent analyses
- 6. Repeat steps 1–4 for each subset of data generated from step 5
- 7. Run indicator species analysis (ISA) at each cluster group level, from 2 groups up to the maximum number possible (all groups must have at least 2 samples)
- 8. Use ISA to settle on the final representative grouping variable for each cluster analysis for preliminary labeling

- 9. Determine preliminary alliance and association names for each of the samples based on cluster membership, species constancy, abundance, and existing classifications
- 10. Develop decision and membership rules for each association and alliance by summarizing species cover, species constancy, and diagnostic species for the type for the keys and descriptions
- 11. Use the decision and membership rules to assign final alliance and association names to all samples included in the analysis and all outlier samples removed from the dataset.

Following the analysis of field data and development of the classification and key, CNPS engaged peer reviewers including state ecologists at VegCAMP (including Rachelle Boul and Todd Keeler-Wolf) and national ecologists at NatureServe (Patrick McIntyre). This process has involved two parallel efforts: 1) evaluate the existing alliance and association units to determine types for addition or revision in both the state and national classification systems, and 2) apply the upper levels of the recently revised USNVC hierarchy to ensure conformity in our state classification (per USNVC 2019). While working to apply the most current version of the 8-level USNVC hierarchy, we also are making recommendations on revisions and refinements for the upper levels of the hierarchy as well as the lower levels (Faber-Langendoen et al. 2018). This dynamic process is on-going since it includes various peer reviewers (including other western regional ecologists from the Washington Heritage Program), whereby updates and improvement still may occur in the future. In the meantime, the California state classification may have slight differences in the alliance and association names as compared to the USNVC (or in their concepts), and we are working towards aligning these state and national efforts.

Upon conferring alliance and association units, CNPS has written detailed local vegetation descriptions for Marin County. CNPS office staff (namely, Kendra Sikes, Savannah Vu, Kelsey Guest, and Julie Evens) wrote and edited the descriptions. The descriptions are divided into four sections based on general lifeform (dominance by trees, shrubs, herbs, and sparsely vegetated); they are organized alphabetically by alliance within each section followed by their respective association descriptions. Alliance descriptions begin with a statewide and a local narrative, including vegetation lifeform summary information and membership rules. Next, a summary of the environmental setting is provided including elevation, aspect, slope, macro topography, ground surface cover, soil texture, geology and county distribution by watershed (see watershed map Figure 1). Site impacts are noted, along with a list of associations found in Marin County. Finally, classification comments are provided along with data

references, global and state rarity ranks, and sample size. References for datasets in the descriptions may not be included in the Reference section of this report. All references are available for review using the bibliography available through *A Manual of California Vegetation* Online (CNPS 2020).

Each alliance and association description includes a stand table that summarizes species composition by type and lists constancy and cover estimate values (average, minimum and maximum) for all taxa occurring in at least 20% of stands. The definitions and conventions used to develop the descriptions and the keys are available as a comprehensive glossary in Appendix A. For vegetation types with a low sample size from Marin County (<5), related surveys from surrounding counties are included in the alliance and association descriptions and Survey IDs are noted.

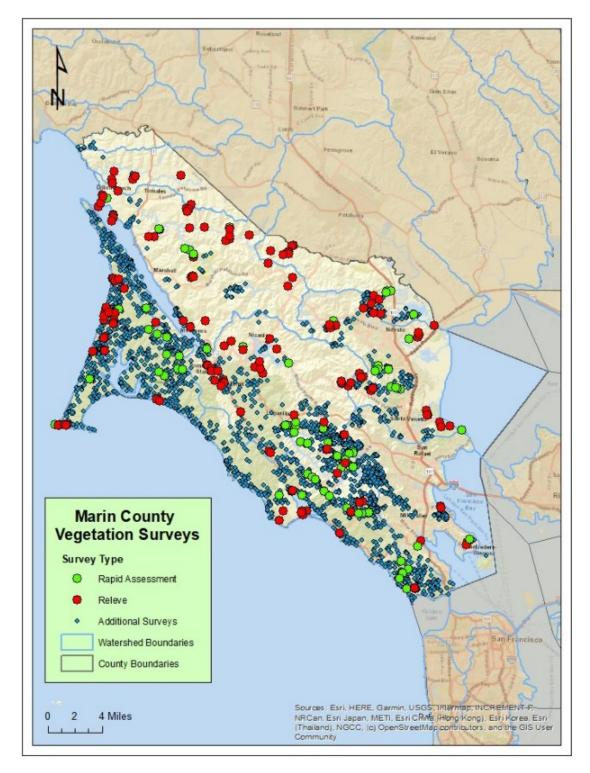
## Results

### **Data Compilation**

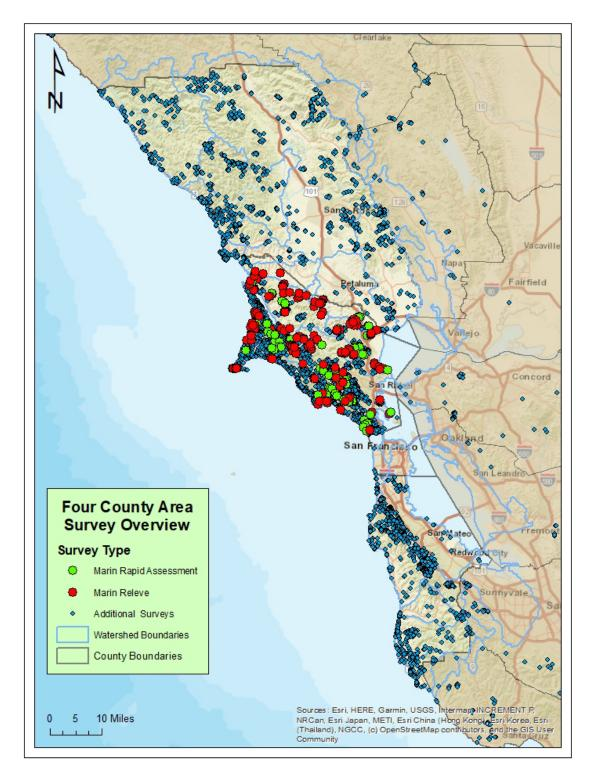
A total of 255 stands of vegetation were sampled in the summer-fall of 2018 and springsummer of 2019 through funding provided specifically for this classification effort, including 84 rapid assessment (RA) and 171 relevé surveys (Figure 2). Additional surveys that were compiled for the analysis from previous sampling and classification efforts in Marin County (2,966) and from adjacent coastal counties (3,186) provided a broader, regional understanding of vegetation types with overlapping floristic and ecological characteristics (Figure 3).

The compiled data were collected between 1992 and 2019 from the Marin Municipal Water District (Evens and Kentner 2006), Marin County Open Space District (Buck and Evens 2010), Point Reyes National Seashore and Golden Gate National Recreation Area (Schirokauer et al. 2003), Sonoma County Vegetation Mapping Program (Klein et al. 2015) and many others (see Table 2). CNPS reviewed the quality and accuracy of the data and archived it with newly collected data into a standardized Microsoft Access database. Data will be publicly available through CDFW's Biogeographic Information and Observation System (BIOS) and other data-sharing utilities upon project completion.

Species names were entered in the survey database as they were recorded in the field, yet the PLANTS Database (USDA NRCS 2020) was used as the standard for nomenclature (both botanical names and accompanying codes) for this classification effort. Taxa that could not be found in the PLANTS Database were assigned codes based on the Jepson eFlora (Jepson Flora Project 2020).



**Figure 2.** Locations of rapid assessment and relevé survey points in Marin County. The red and green points show surveys collected in 2018 and 2019 specifically for this project. The smaller blue points show surveys compiled from other projects in Marin County and included in the classification.



**Figure 3.** Locations of survey points in four Bay Area counties. The red and green points show surveys collected in Marin County during 2018 and 2019 for this project. The smaller blue points show surveys included in the classification analyses from other projects in adjacent coastal counties.

**Table 2.** Compilation of vegetation classification samples by focal area and entity within Marin County.

Focus/Location of sampling	Entity	Type of survey	# of samples
Marin County	Golden Gate National Parks Conservancy / D. Franco	Rapid assessments, Relevés	255
Marin County	Marin Co. Open Space District / M. Martin	Relevés, Accuracy Assessments	430
Marin County	Marin Municipal Water District/J. Klein & A. Williams	Rapid assessments, Relevés, Monitoring	520
Marin Grasslands	OneTam	Relevés	40
Marin County	NPS San Francisco Bay Area Network/E. Wrubel	Nested permanent plots, Transects	161
Point Reyes	National Park Service	Rapid assessments, Relevés, Accuracy Assessment, Transects	1498
Tennessee Valley	National Park Service	Wetland delineation	42
Bay Area Hyperspectral Vegetation Mapping	Sonoma State Univ./M. Clark	Plot-based rapid assessments	44
Coastal Prairie	Sonoma State Univ./C. Luke & UC Davis/A. Solomeschsch	Relevés using cover classes	186
Maritime chaparral	UC Santa Cruz/B. Hall & San Francisco State/M. Vasey	Relevés	8
Rare Plant Communities	CNPS & CA Dept. Fish & Wildlife	Line Intercept	6
Rangeland Management	Point Blue Conservation Science	Transects	9
Northern Coastal Scrub	San Francisco State/E. Wrubel	Rapid assessments, Relevés	22
		Total	3221

### Classification

Vegetation RA and relevé data were analyzed by CNPS in 2019 for tree and shrub types and in 2020 for herbaceous types. An additional 3,186 surveys from neighboring counties were included to provide a broader, regional understanding of vegetation types with overlapping floristic and ecological characteristics (Figure 3). The dataset was partitioned into five subsets during analysis that broadly corresponded to patterns of redwoods, other trees, chaparral, other shrub/herbs, and saline/riparian. Cluster and

Indicator Species Analyses were conducted on each of the five subsets to select appropriate cluster grouping variables for community classification. Both broad- and fine-scale cluster grouping variables were selected for each subset based on the presence of relatively high numbers of significant indicators and low average p-values.

After CNPS produced a draft classification, VegCAMP and NatureServe ecologists reviewed it and provided feedback for additional refinement. The floristic vegetation classification resulted in approximately 110 alliances and 280 associations within Marin County: 26 tree-overstory, 29 shrubland, 53 herbaceous/grassland and 2 sparsely vegetated alliances (Table 3); and 79 tree-overstory, 72 shrubland, 127 herbaceous/grassland and 3 sparsely vegetated associations (Appendix B, Table 4). Of the types classified, 20 alliances and 39 associations are considered "Semi-Natural" or "Ruderal" because they are dominated and characterized by non-native plants that are reproducing and maintaining populations in the wild.

The attributes of sampled vegetation, including species composition, structure, and cover, were used to develop a floristic key to vegetation types of Marin County (Appendix C) and the descriptions (Appendix D). The field key is organized by vegetation layer (e.g., tree-overstory, shrubland, herbaceous), USNVC hierarchical level (e.g., Group, Alliance, and Association), and environmental setting (e.g., riparian / wetland, upland). The field key provides users the ability to assess vegetation types while in the field. Field testing of the vegetation key was performed in collaboration with the mapping team during field reconnaissance in June 2019. Both the field key and descriptions contain membership rules for each alliance in the classification. Upon establishing these membership rules, all outliers or other surveys removed from the initial analysis were subsequently classified to alliance and association. While 6,407 surveys were included in the comprehensive vegetation classification analysis, only those located in Marin County (3,221 surveys) are included in the descriptions, unless otherwise noted in the classification comments (when sample size was low). Eighteen surveys were excluded from the final descriptions because they were classified above alliance level, to the group or macrogroup level.

Additionally, Table 5 in Appendix B represents the classification list of alliances and associations in Marin County nested within the USNVC hierarchy. The classification names for each field survey are located in a survey database. The survey data will be publicly available upon project completion through CDFW's Biogeographic Information and Observation System (BIOS).

**Table 3.** Alliance list with sample size for surveys collected in Marin County, California. An asterisk (\*) denotes alliances that are likely present or known to be present but do not have classification surveys in the County.

Lifeform	Alliance Name	n
Forest	Acer macrophyllum – Alnus rubra Alliance	85
And	Acer negundo Alliance	1
Woodland	Aesculus californica Alliance	6
	Alnus rhombifolia Alliance	3
	Arbutus menziesii Alliance	40
	<i>Eucalyptus</i> spp. – <i>Ailanthus altissima</i> – <i>Robinia pseudoacacia</i> Semi- Natural Alliance	2
	Fraxinus latifolia Alliance*	0
	Hesperocyparis (sargentii, macnabiana) Alliance	22
	Hesperocyparis macrocarpa – Pinus radiata Semi-Natural Alliance	15
	Notholithocarpus densiflorus Alliance	17
	Pinus muricata – Pinus radiata Alliance	62
	Platanus racemosa – Quercus agrifolia Alliance	1
	Pseudotsuga menziesii – (Notholithocarpus densiflorus – Arbutus menziesii) Alliance	155
	<i>Quercus (agrifolia, douglasii, garryana, kelloggii, lobata, wislizeni)</i> Alliance	2
	Quercus agrifolia Alliance	88
	Quercus chrysolepis (tree) Alliance	12
	Quercus douglasii Alliance	8
	Quercus garryana (tree) Alliance	8
	Quercus kelloggii Alliance	18
	Quercus lobata Alliance	15
	Quercus lobata Riparian Alliance	5
	Quercus wislizeni – Quercus parvula (tree) Alliance	9
	Salix gooddingii – Salix laevigata Alliance	3
	Salix lucida ssp. lasiandra Alliance	6
	Sequoia sempervirens Alliance	119
	Umbellularia californica Alliance	189
Shrubland	<i>Acacia</i> spp. – <i>Grevillea</i> spp. – <i>Leptospermum laevigatum</i> Semi- Natural Alliance*	0
	Adenostoma fasciculatum Alliance	47
	Arctostaphylos (bakeri, montana) Alliance	29
	Arctostaphylos (canescens, manzanita, stanfordiana) Alliance	13
	Arctostaphylos (nummularia, sensitiva) – Chrysolepis chrysophylla Alliance	44
	Arctostaphylos glandulosa Alliance	62
	Artemisia californica – (Salvia leucophylla) Alliance	41
	Baccharis pilularis Alliance	418
	Ceanothus cuneatus Alliance	8

Lifeform	Alliance Name	n
	Ceanothus thyrsiflorus Alliance	41
	Cornus sericea Alliance*	0
	Corylus cornuta var. californica Alliance	18
	<i>Cytisus scoparius – Genista monspessulana – Cotoneaster</i> spp. Semi-Natural Alliance	25
	Diplacus aurantiacus Alliance	2
	Frangula californica – Rhododendron occidentale – Salix breweri Alliance	1
	Gaultheria shallon – Rubus (ursinus) Alliance	25
	Lotus scoparius – Lupinus albifrons – Eriodictyon spp. Alliance	3
	Lupinus arboreus Alliance	36
	Lupinus chamissonis – Ericameria ericoides Alliance	30
	Prunus ilicifolia – Heteromeles arbutifolia – Ceanothus spinosus	1
	Quercus durata Alliance	8
	Quercus wislizeni – Quercus chrysolepis (shrub) Alliance	23
	Rhododendron columbianum Alliance	3
	Rubus armeniacus - Sesbania punicea - Ficus carica Semi-Natural Alliance*	0
	Rubus spectabilis – Morella californica Alliance	32
	Salix exigua Alliance	2
	Salix Iasiolepis Alliance	57
	Salix hookeriana – Salix sitchensis – Spiraea douglasii Alliance*	0
	Toxicodendron diversilobum Alliance	16
Herbaceous	Abronia latifolia – Ambrosia chamissonis Alliance	6
	Ammophila arenaria Semi-Natural Alliance	16
	Amsinckia (menziesii, tessellata) – Phacelia spp. Alliance	1
	Atriplex prostrata – Cotula coronopifolia Semi-Natural Alliance	1
	Avena spp. – Bromus spp. Semi-Natural Alliance	59
	Azolla (filiculoides, microphylla) Alliance	3
	Bolboschoenus maritimus Alliance	2
	Brassica nigra – Centaurea (solstitialis, melitensis) Semi-Natural Alliance	7
	Bromus carinatus – Elymus glaucus Alliance	52
	Cakile (edentula, maritima) Provisional Semi-Natural Alliance	1
	Calamagrostis nutkaensis Alliance	51
	Carex barbarae Alliance	3
	Carex nudata Alliance*	0
	Carex obnupta – Oenanthe sarmentosa – Scirpus microcarpus Alliance	75
	Ceratophyllum demersum Aquatic Provisional Alliance	1
	<i>Conium maculatum – Foeniculum vulgare</i> Semi-Natural Alliance	3
	Corethrogyne filaginifolia – Eriogonum (elongatum, nudum) Alliance*	0
	<i>Cortaderia (jubata, selloana)</i> Semi-Natural Alliance	1

Lifeform	Alliance Name	n
	Cynosurus echinatus – Arrhenatherum elatius Semi-Natural Alliance	2
	Deschampsia cespitosa – Festuca rubra Brackish Salt Marsh Alliance	1
	Deschampsia cespitosa – Hordeum brachyantherum – Danthonia californica Alliance	62
	Distichlis spicata Alliance	33
	<i>Eichhornia crassipes – Ludwigia (hexapetala, peploides)</i> Provisional Semi-Natural Alliance	2
	Eleocharis (acicularis, macrostachya) Alliance	6
	Eriophyllum staechadifolium – Erigeron glaucus – Eriogonum latifolium Alliance	22
	Eryngium aristulatum Alliance	1
	Eschscholzia (californica) – Lupinus (nanus) Alliance	10
	Festuca idahoensis – Danthonia californica Alliance	99
	Holcus lanatus – Anthoxanthum odoratum Semi-Natural Alliance	25
	Hydrocotyle (ranunculoides, umbellata) Alliance	2
	Juncus (effusus, patens) – Carex (pansa, praegracilis) Alliance	130
	Lasthenia californica – Plantago erecta – Vulpia microstachys Alliance	31
	Lasthenia glaberrima Alliance	2
	<i>Lepidium latifolium – (Lactuca serriola)</i> Semi-Natural Alliance	1
	Leymus cinereus – Leymus triticoides Alliance	2
	Leymus mollis Alliance	2
	Lolium perenne Semi-Natural Alliance	24
	Mesembryanthemum spp. – Carpobrotus spp. Semi-Natural Alliance	8
	Mimulus (guttatus) Alliance	1
	Nassella spp. – Melica spp. Alliance	120
	Nuphar lutea Alliance	2
	Phalaris aquatica – Phalaris arundinacea Semi-Natural Alliance	11
	Poa pratensis – Agrostis gigantea – Agrostis stolonifera Semi-Natural Alliance	6
	Polygonum lapathifolium – Xanthium strumarium Alliance	9
	Sarcocornia pacifica (Salicornia depressa) Alliance	76
	Schoenoplectus (acutus, californicus) Alliance	13
	Sedum spathulifolium Provisional Alliance	4
	, Selaginella (bigelovii, wallacei) Alliance	2
	Sparganium (angustifolium) Alliance	4
	Spartina foliosa Alliance	5
	<i>Trifolium variegatum</i> Alliance	3
	Typha (angustifolia, domingensis, latifolia) Alliance	10
	Zostera (marina, pacifica) Pacific Aquatic Alliance*	0
Sparsely /egetated	Allium spp. – Streptanthus spp. – Hesperolinon spp. Serpentinite Alliance	8
- <u>-</u>	Dudleya cymosa – Dudleya lanceolata / Lichen – Moss Alliance	6

## Discussion

In the approximately 332,800 acres of land (or 1,300 km2) in Marin County, the diversity of vegetation types is superlative -- from tidal marshes and coastal freshwater marshes, to beach dune and dune scrub, to maritime and mesic chaparral, to oak woodland and tanoak forests, to Douglas-fir and redwood forests of many varieties. The fine-scale classification of vegetation has resulted in differentiating new alliances for the Manual of California Vegetation, including serpentine barrens (*Allium* spp. – *Streptanthus* spp. – *Hesperolinon* spp. Serpentine Alliance), coastal beach scrub (*Eriophyllum staechadifolium* – *Erigeron glaucus* – *Eriogonum latifolium* Alliance), coastal bluff scrub (*Gaultheria shallon* – *Rubus (ursinus)* Alliance), and non-native coastal conifer stands (*Hesperocyparis macrocarpa* – *Pinus radiata* Semi-Natural Alliance).

Upon conferring with the National Vegetation Classification, a few alliances from the Manual have been split at a finer-scale such differentiating riparian valley oak forest (Quercus lobata Riparian Alliance) from upland stands, while other alliances that are localized in the Greater Bay Area have been merged together into broader concepts across various habitats including maritime chaparral (Arctostaphylos (nummularia, sensitiva) – Chrysolepis chrysophylla Alliance) and xeric serpentine chaparral (Arctostaphylos (bakeri, montana) Alliance). Other more broadly distributed types from western North America have been combined together from previously separate alliances based on overlapping lowland and coastal plant assemblages, yet they are separated from similar montane assemblages, including wet meadow (e.g., Deschampsia cespitosa – Hordeum brachyantherum – Danthonia californica Alliance), moist meadow (e.g., Festuca idahoensis - Danthonia californica Alliance), and riparian scrub (e.g., Frangula californica – Rhododendron occidentale – Salix breweri Alliance). Additionally, ruderal or seral scrub types have been simplified into broader concepts (e.g., Cytisus scoparius – Genista monspessulana – Cotoneaster spp. Semi-Natural Alliance, Lotus scoparius – Lupinus albifrons – Eriodictyon spp. Alliance).

Additionally, a few types in the USNVC are being split and/or recognized at the Alliance level, pending either review by western regional ecologists or database management by NatureServe for acceptance nationally. This includes the *Arbutus menziesii* and *Notholithocarpus densiflorus* alliances being split and the *Umbellularia californica* Alliance being recognized. A summary of these changes from both the state and national systems are included in Appendix B, Table 5. Some decisions still pending review by Western Heritage ecologists include the broadening or merging of alliance concepts for coastal freshwater to brackish marshes and aquatic wetlands, in which we are still gathering input and analysis from California to Washington and east to Colorado. Other pending decisions include placement of some alliances in the USNVC hierarchy, including the placement of *Eleocharis (macrostachya, acicularis)* Alliance at the Group level. These and future revisions will be forthcoming in the Manual of

California Vegetation and the USNVC, and updates to state rarity ranking will also need to be addressed once fine-scale mapping and classification data are synthesized and evaluated.

The classification does recognize various 'semi-natural' or 'ruderal' types when invasive (non-native) or native weedy generalist plant species overwhelmingly dominate stands (e.g., >90% relative cover), and substantially replace the typical native diagnostic plants. Setting a high threshold minimizes the creation of new types until it is certain that a characteristic combination of species has been formed (Faber-Langendoen et al. 2018). This includes the *Ammophila arenaria, Mesembryanthemum* spp. – *Carpobrotus* spp., among various other herbaceous alliances. One expanded ruderal shrubland type is the *Cytisus scoparius* – *Genista monspessulana* – *Cotoneaster* spp. Alliance and a new type is the *Acacia* spp. – *Grevillea* spp. – *Leptospermum laevigatum* Alliance (which was primarily observed during mapping reconnaissance). Classifying and mapping these ruderal types can be important to identify and evaluate restoration actions, particularly for ruderal types that negatively impact the local ecosystems – i.e., when the impacts of non-native plant dominance change the natural ecological processes and/or increase threats (e.g., non-native herbs disrupting active dune assemblages, invasive shrubs increasing fuel loads and wildfire threats).

### References

- Braun-Blanquet, J. 1932. Plant Sociology: The Study of Plant Communities. (Translated by G.D. Fuller and H.S. Conard). McGraw-Hill, New York and London.
- Buck, J. and J. Evens. 2010. Classification of Vegetation Associations from the Marin County Open Space District in Marin County, California. California Native Plant Society, Sacramento, CA. <u>https://www.cnps.org/wp-content/uploads/2019/01/vegmarin\_co\_open\_sp-vegreport.pdf</u>
- CalWater. 2004. California Interagency Watershed Map of 1999 (Calwater 2.2.1), digital map.
- CNPS [California Native Plant Society]. 2020. A Manual of California Vegetation, Online Edition. California Native Plant Society, Sacramento, CA. <u>https://vegetation.cnps.org/</u> (accessed Mar 2020 to May 2021)
- Dufrêne, M., and P. Legendre.1997. Species assemblages and indicator species: the need for a flexible asymmetrical approach. Ecological Monographs 67:345-366.
- Evens, J. M., and E. Kentner. 2006. Classification of Vegetation Associations from the Mount Tamalpais Watershed, Nicasio Reservoir, and Soulajule Reservoir in Marin County, California. California Native Plant Society, Sacramento, CA. <u>https://www.cnps.org/wp-content/uploads/2019/01/veg-</u> <u>mmwd\_vegetation\_report\_2006\_06.pdf (accessed Dec 2020)</u>
- Faber-Langendoen, D., J. Drake, S. Gawler, M. Hall, G. Kittel, S. Menard, C. Nordman, M. Pyne, M. Reid, L. Sneddon, K. Schulz, J. Teague, M. Russo, K. Snow, P. Comer. 2012. *Macrogroups and Groups for the U.S. National Vegetation Classification*. NatureServe, Arlington, VA. + Appendices.
- Faber-Langendoen, D., T. Keeler-Wolf, D. Meidinger, D. Tart, B. Hoagland, C. Josse, G. Navarro, S. Ponomarenko, J. Saucier, A. Weakley, and P. Comer. 2014. EcoVeg: a new approach to vegetation description and classification. Ecological Monographs 84: 533–561.https://doi.org/10.1890/13-2334.1 (accessed 8 January 2021)
- Faber-Langendoen, D., K. Baldwin, R. K. Peet, D. Meidinger, E. Muldavin, T. Keeler-Wolf and C. Josse. 2018. The EcoVeg approach in the Americas: U.S., Canadian and International Vegetation Classifications. Phytocoenologia. 48: 215–237. <u>https://doi.org/10.1127/phyto/2017/0165</u> (accessed 11 May 2021)
- Federal Geographic Data Committee (FGDC). 2008. National Vegetation Classification Standard, Version 2 FGDC-STD-005-2008 (version 2). Vegetation Subcommittee, Federal Geographic Data Committee, FGDC Secretariat, U.S. Geological Survey. Reston, VA. 55 pp. + Appendices.

- Howell, J. T. 1970. Marin Flora: Manual of the flowering plants and ferns of Marin County, California. Photos by Charles T. Townsend. 2d ed, with suppl. Berkeley: University of California Press.
- Jepson Flora Project (eds.) 2020. Jepson eFlora, https://ucjeps.berkeley.edu/eflora/ (accessed Mar 2020 to Dec 2020)
- Jennings, M.D., D. Faber-Langendoen, O.L. Loucks, R.K. Peet, and D. Roberts. 2009. Standards for associations and alliances of the U.S. National Vegetation Classification. Ecological Monographs 79: 173–199.
- Jennings, M. D., D. Faber-Langendoen, R. K. Peet, O. L. Loucks, D. C. Glenn-Lewin, A. Damman, M. G. Barbour, R. Pfister, D. H. Grossman, D. Roberts, D. Tart, M. Walker, S. S. Talbot, J. Walker, G. S. Hartshorn, G. Waggoner, M. D. Abrams, A. Hill, and M. Rejmanek. 2006. Description, documentation, and evaluation of associations and alliances within the U.S. National Vegetation Classification, Version 4.5. Vegetation Classification Panel, The Ecological Society of America, Washington, DC.
- Klein, A., Keeler-Wolf, T. and J. Evens. 2015. Classification of the Vegetation Alliances and Associations of Sonoma County, California. <u>http://nrm.dfg.ca.gov/FileHandler.ashx?DocumentID=115808</u> (accessed Mar 2020)
- McCune, B., and J.B. Grace. 2002. Analysis of ecological communities. MjM Software Design, Glenedon Beach, OR.
- McCune, B., and M.J. Mefford. 1997. Multivariate analysis of ecological data. MjM Software. Glenedon Beach, OR.
- McCune, B., and M.J. Mefford. 2006. PC-ORD. Multivariate Analysis of Ecological Data. Version 5.33. MjM Software, Gleneden Beach, Oregon, U.S.A.
- R Core Team. 2013. R: A language and environment for statistical computing. R Foundation for Statistical Computing, Vienna, Austria. <u>http://www.R-project.org/</u> (accessed Jan 2019)
- Sawyer, J.O., T. Keeler-Wolf, and J.M. Evens. 2009. A Manual of California Vegetation, Second Edition. California Native Plant Society, Sacramento, CA.
- Schirokauer, D., T. Keeler-Wolf, J. Meinke, and P. van der Leeden. 2003. Plant Community Classification and Mapping Project Final Report: Point Reyes National Seashore, Golden Gate National Recreation Area, San Francisco Water Department Watershed Lands, Mount Tamalpais, Tomales Bay, and Samuel P. Taylor State Parks. Available: <u>https://irma.nps.gov/DataStore/Reference/Profile/650014</u>. (accessed Mar 2020)
- USDA, NRCS. 2020. The PLANTS Database. National Plant Data Team, Greensboro, NC 27401-4901 USA. http://plants.usda.gov.

- USNVC [United States National Vegetation Classification]. 2019. United States National Vegetation Classification Database, V2.03. Federal Geographic Data Committee, Vegetation Subcommittee, Washington DC. <u>http://usnvc.org/explore-classification/</u> (accessed January 2020 to December 2020)
- VegCAMP. 2020. Survey of California Vegetation Classification and Mapping Standards. June 22, 2020. California Department of Fish and Wildlife, Vegetation Classification & Mapping Program, Sacramento, CA. <u>https://nrm.dfg.ca.gov/FileHandler.ashx?DocumentID=102342&inline</u>. (accessed December 2020)

# Appendix A

# Glossary

The following terms with their respective definitions have been established in developing the vegetation classification, keys, and descriptions.

- Taxon Species names defined in the PLANTS Database (USDA NRCS 2020), except in two cases: When a more current name has been assigned in the Jepson eflora (Jepson Flora Project 2020), or for general vegetation terms such as moss and lichen.
- Lifeform terms:
- Tree Is a one-stemmed woody plant that normally grows to be greater than 5 meters tall. In some cases, trees may be multiple-stemmed (ramifying) after fire or other disturbance, but size of mature plants is typically greater than 5 m and undisturbed individuals of these species are usually single stemmed.
- Regenerating tree seedlings and saplings defined as follows:
  - Seedlings trees clearly of a young age that have less than 1" diameter at breast height (dbh) or have not reached breast height. Applies only to trees propagating from seed; resprouts are not recorded here even if they meet the size requirements.
  - Saplings trees with 1" 6" dbh and young in age, OR small trees that are less than 1" dbh, are clearly of appreciable age, and are kept short by repeated browsing, burning, or other disturbance. Includes trees that are re-sprouting from roots or stumps following fire, logging or other disturbance. These re-sprouts may exhibit a shrubby form, with multiple small trunks, but are species that are generally considered trees. If a majority of the trunks are greater than 6" dbh, then the re-sprouts would be recorded under the "Tree" stratum.
- **Understory tree** trees that grow beneath the main canopy of a forest/woodland.
- Shrub Is normally a multi-stemmed woody plant that generally has several erect, spreading, or prostrate stems and that is usually between 0.2 meters and 5 meters tall, giving it a bushy appearance. Definitions are blurred at the low and the high ends of the height scales. At the tall end, shrubs may approach trees based on disturbance frequencies (e.g., old-growth re-sprouting species such as *Quercus wislizeni*, etc., may frequently attain "tree size"). At the low end, woody perennial herbs or sub-shrubs of various species are often difficult to categorize into a single life-form; usually sub-shrubs (per USDA-NRCS 2020) were categorized in the "shrub" category.
- **Herb** Is any vascular plant species that has no main woody stem-development, and includes grasses, forbs, and perennial species that die-back seasonally.

- Cryptogam Is a nonvascular plant or plant-like organism without specialized water or fluid conducting vascular tissue (i.e., xylem and phloem). Includes mosses, lichens, liverworts, hornworts, and algae.
- **Cover** The primary metric used to quantify the abundance of a particular species or a particular vegetation layer within a plot. It was measured by estimating the aerial extent of the living plants, or the "bird's-eye view" looking from above for each category. Various subcategories of cover for species and vegetation are defined as follows:
- Absolute cover Refers to the actual percentage of the ground (surface of the plot or stand) that is covered by a species or group of species. For example, *Pseudotsuga menziesii* covers between 5% and 10% of the stand. Absolute cover of all species or groups if added in a stand or plot may total greater or less than 100% because it is not a proportional number.
- Relative cover Refers to the amount of the surface of the plot or stand sampled that is covered by one species (or physiognomic group) as compared to (relative to) the amount of surface of the plot or stand covered by all species (in that group). Thus, 50% relative cover means that half of the total cover of all species or physiognomic groups is composed of the single species or group in question. Relative cover values are proportional numbers and, if added, total 100% for each stand (sample).
- Dense/Continuous cover Used to describe individual layers of vegetation (tree, shrub, herb, or subdivisions of them) where there is greater than 66 percent absolute cover.
- **Intermittent cover** Used to describe individual layers of vegetation (tree, shrub, herb, or subdivisions of them) where there is 33-66 percent absolute cover.
- **Open cover** Used to describe individual layers of vegetation (tree, shrub, herb, or subdivisions of them) where the cover is less than 33 percent absolute cover.
- Sparse cover Used to describe individual layers of vegetation (tree, shrub, herb, or subdivisions of them) where the *average* cover value is <2% absolute cover (though the range in cover could be <1-9% cover).</li>
- Emergent A plant (or vegetation layer) is considered emergent if it includes plants that rises above a predominant vegetation layer, but that are sparse in cover. It is considered as a member of the next tallest layer, but typically has an absolute cover < 10%.</li>
- **Constancy, Cover-Abundance, and Related Terms** Used in the key, descriptions and the vegetation constancy tables for the species summarized within all stands of the alliance or association (codes from tables in parentheses):
  - Constancy (Con) Number of occurrences divided by the number of samples X 100%
  - Diagnostic A species or group of species whose relative constancy or abundance differentiates one vegetation type from another; the term can include character, constant, differential, and indicator species (Jennings et al. 2006).
  - **Dominant** (D) Must be in at least 75% of the samples, with at least 50% relative cover in all samples.
  - **Co-dominant** (cD) Must be in at least 75% of the samples, with at least 30% relative cover in all samples.

- Characteristic (Char) Present in at least 75% of the samples for that vegetation type, with no restriction on cover.
- **Abundant** Present in 50 to 75% of the samples, with at least 50% relative cover.
- Usually/Often (Often) Present in 50 to 75% of the samples, with no restriction on cover.
- **Sometimes** Present in 25 to 50% of the samples, with no restriction on cover.
- Average (Avg) and Relative Cover (RelCov) Average cover for a taxon in a vegetation type is calculated as the sum of its 'absolute' cover values divided by the total sample size; relative cover is calculated as the comparative sum of cover values for one taxon compared to the sum of cover values of other taxa, in which proportional numbers are derived (see Cover section for more details).
- Minimum (Min) and Maximum (Max) The minimum and maximum cover values that a taxon had from the surveys of a vegetation type. Values could be an absolute cover value (e.g., 1%) and/or a mid-point value of a cover class (e.g., 2.5% for a cover class of 1–5%) depending on data available
- **Stand** Is the basic physical unit of vegetation in a landscape. It has no set size. Some vegetation stands are very small such as wetland seeps, and some may be several square kilometers in size such as desert or forest types. A stand is defined by two main unifying characteristics:
  - It has *compositional* integrity. Throughout the site, the combination of species is similar. The stand is differentiated from adjacent stands by a discernable boundary that may be abrupt or gradual.
  - It has *structural* integrity. It has a similar history or environmental setting, affording relatively similar horizontal and vertical spacing of plant species. For example, a hillside forest formerly dominated by the same species, but that has burned on the upper part of the slope and not the lower is divided into two stands. Likewise, a sparse woodland occupying a slope with shallow rocky soils is considered a different stand from an adjacent slope of a denser woodland/forest with deep moister soil and the same species.
- Vegetation:
- Woodland and forest vegetation: In the National Vegetation Classification, a woodland is defined as a tree-dominated stand of vegetation with between 25 and 60 percent cover of trees and a forest is defined as a tree-dominated stand of vegetation with 60 percent or greater cover of trees.
- Shrubland vegetation: Shrubs (including dwarf-shrubs) are evenly distributed throughout the stand, providing a consistent (even if sparse) structural component, and one or both of the following criteria are met: (1) Shrubs influence the distribution or population dynamics of other plant species; (2) Shrubs play an important role in ecological processes within the stand.
- Herbaceous vegetation: Herbs are evenly distributed throughout the stand, providing a consistent (even if sparse) structural component, and play an important role in ecological processes within the stand, and the stand cannot be characterized as a tree or shrub stand.

- Nonvascular vegetation: Nonvascular organisms provide a consistent (even if sparse) structural component and play an important role in ecological processes within the stand.
- Semi-natural/ruderal vegetation: Stands characterized by naturalized non-native species. Examples include *Tamarix* spp., and *Brassica* spp. Note: the terminology for semi-natural versus ruderal plant communities is still under discussion with ESA Vegetation Panel and Hierarchy Review Working Group, and in the last 5 years the classification names have gone back and forth between these two terms.
- US National Vegetation Classification (USNVC, or NVC) Hierarchy Levels:
  - Class A vegetation classification unit of high rank (1st level) defined by a broad combination of dominant general growth forms adapted to basic moisture, temperature, and/or substrate or aquatic conditions (FGDC 2008).
  - Subclass A vegetation classification unit of high rank (2nd level) defined by a combination of general dominant and diagnostic growth forms that reflect global mega- or macroclimatic factors driven primarily by latitude and continental position, or that reflect overriding substrate or aquatic conditions (FGDC 2008).
  - Formation A vegetation classification unit of high rank (3rd level) defined by a Combination of dominant and diagnostic growth forms that reflect global macroclimatic conditions as modified by altitude, seasonality of precipitation, substrates, and hydrologic conditions (FGDC 2008).
  - Division A vegetation classification unit of intermediate rank (4<sup>th</sup> level) defined by a combination of dominant and diagnostic growth forms and a broad set of diagnostic plant species that reflect biogeographic differences in composition and continental differences in mesoclimate, geology, substrates, hydrology, and disturbance regimes (FGDC 2008).
  - Macrogroup A vegetation classification unit of intermediate rank (5<sup>th</sup> level) defined by a moderate set of diagnostic plant species and diagnostic growth forms that reflect biogeographic differences in composition and sub-continental to regional differences in mesoclimate, geology, substrates, hydrology, and disturbance regimes (FGDC 2008).
  - Group A vegetation classification unit of intermediate rank (6<sup>th</sup> level) defined by combinations of relatively narrow sets of diagnostic plant species (including dominants and co-dominants), broadly similar composition, and diagnostic growth forms that reflect biogeographic differences in mesoclimate, geology, substrates, hydrology, and disturbance regimes (FGDC 2008).
  - Alliance A classification unit of vegetation of low rank (7<sup>th</sup> level), containing one or more associations and defined by one or more diagnostic species, often of high cover, in the uppermost layer or the layer with the highest canopy cover. Alliances reflect physiognomy as well as regional to subregional climates, substrates, hydrology, and disturbance regimes (Jennings et al. 2006, FGDC 2008). The USNVC assigns Alliances a database code and scientific name.
  - Association A vegetation classification unit of low rank (8<sup>th</sup> level) defined by a diagnostic species, a characteristic range of species composition, physiognomy, and distinctive habitat conditions (Jennings et al. 2006). Associations reflect local topo-edaphic climates, substrates, hydrology, and disturbance regimes.
- Other Classification Terms:

- Provisional Type A vegetation type that is not yet formally described, but expected to be an addition to the existing list of USNVC types for a project area. The type may be represented by plot samples (e.g., <10 samples), while it may or may not be particularly common or because it is localized in extent; however, it could be documented in additional location(s) outside of the study area.</li>
- Conservation Rank The California Department of Fish and Wildlife's Vegetation Classification and Mapping Program's Survey of California Vegetation (SCV) uses the state Heritage Program methodology per NatureServe for natural community conservation ranks as defined below (and see http://www.natureserve.org). "G" indicates the alliance's rarity and threat globally, and "S" indicates the alliance's rarity and threat in California:
- **G1 and S1** Critically Imperiled—At very high risk of extinction due to extreme rarity. Often 5 or fewer viable occurrences and/or up to 518 hectares.
- G2 and S2 Imperiled—At high risk of extinction due to very restricted range, very few occurrences, steep declines, or other factors. Often 6–20 viable occurrences, and/or 518–2,590 hectares
- G3 and S3 Vulnerable—At moderate risk of extinction due to a restricted range, relatively few populations, recent and widespread declines, or other factors. Often 21–100 viable occurrences and/or 2,590–12,950 hectares.
- G4 and S4 Apparently Secure—Uncommon but not rare; some cause for longterm concern due to declines or other factors. Often greater than 100 viable occurrences and/or more than 12,950 hectares.
- **G5 and S5** Secure—Common; widespread and abundant.

Notes:

- If a vegetation type (i.e., alliance or association) is marked with a G1 through a G3 code, it is rare and threatened throughout its range. A type marked with a G5 and an S1 through an S3 code is secure through its range outside the state but is rare and threatened in California. A G4/S4 type may or may not be endemic to the state and is secure statewide.
   Semi-natural alliances and associations are not ranked.
- Abbreviations and Other Characters:
  - Parentheses () When parentheses are used around a species name within a vegetation type name, it indicates that the species is often present as an indicator of that association or alliance, but it does not meet a threshold of 75% or more constancy. The parentheses may be used around the full scientific name or only around the species epithet. An example is the *Pinus muricata (Arbutus menziesii Notholithocarpus densiflorus) / Vaccinium ovatum* Association. If parentheses are only around the species epithet, it means that the genus is consistently present but another species could also be present from that genus. An example is the *Artemisia californica / Nassella (pulchra)* Association, where the genus may be represented by one or more species found within the parentheses.
  - **NVC Alliance Code:** The assigned database code and scientific name for the Alliances in the USNVC.

- Local Environmental Attributes Used in the alliance and association descriptions.
  - Macrotopography broad topographic term to describe general position of a stand in the surrounding watershed (e.g., top, upper third, middle third, lower third, and/or bottom) followed by the number of surveys noted in parentheses within each position.
  - **% Surface cover:** The abiotic ground surface substrates of the plot/survey.
    - Large rock percent cover of rocks on the ground with a diameter greater than 25 cm. Includes rocks that were recorded in the field as bedrock, boulder (>60 cm in diameter) and stone (>25 cm – 60 cm in diameter).
    - Small rock percent cover of rocks on the ground with a diameter ranging from 2 mm to 25 cm. Includes rocks that were recorded in the field as gravel (2 mm – 7.5 cm in diameter) and cobble (>7.5 cm – 25 cm in diameter).
    - Fines Cover percent (exposed) cover of fine sediment or soil particles with a diameter less than 2 mm; i.e., ground that is not covered by litter, small rock, or large rock.
    - Litter Cover percent cover of litter, duff, and/or unattached wood on the ground.
    - Marin County Watersheds List of county-wide distribution by watershed unit followed by the number of surveys noted in parentheses within each unit (CalWater 2004).
- Site Impacts Used in the alliance and association descriptions to depict the degree of non-native plant cover and most frequent or abundant non-native plant species. Categories for the average non-native plant cover relative to native cover include low (≤20% relative cover), moderate (20-50% relative cover), and high (>50% relative cover).

# Appendix B

# **Vegetation Classification Tables**

Vegetation Classification for Marin County is organized within two tables, one including the Alliances and Associations, and the other with Alliances nested in the current USNVC hierarchy.

**Table 4.** Alliances and associations with surveys in Marin County (number of surveys in column Co), with number of surveys classified for that association in the greater Bay Area (in column All). Status column (Stat) includes the following abbreviations for association status: rev = revised definition, new = new type. An asterisk (\*) denotes alliances that are likely present or are present but without classification surveys in the County.

ifeform Iliance	Association	Co	All	Stat
	nd Woodland		All	Jiai
	r macrophyllum – Alnus rubra			
Acc	Acer macrophyllum / (Rubus ursinus)	4	10	rev
	Alnus rubra / Rubus spectabilis – Sambucus racemosa	34	43	
	Alnus rubra / Salix lasiolepis – Rubus spp.	29	45	rev
	Umbellularia californica – Acer macrophyllum	13	24	rev
	Umbellularia californica / Rhododendron occidentale	5	7	rev
Ace	r negundo		<b>'</b>	
	Acer negundo / (Rubus ursinus)	1	10	rev
Δρς	culus californica	-		
700	Aesculus californica – Umbellularia californica	4	10	rev
	Aesculus californica / Toxicodendron diversilobum / Moss	2	14	
Alnı	Is rhombifolia			
	Alnus rhombifolia – Umbellularia californica – (Quercus chrysolepis)	3	8	rev
Arbi	utus menziesii			
	Arbutus menziesii – (Quercus agrifolia)	21	43	rev
	Arbutus menziesii – Umbellularia californica	19	29	
Euc	alyptus spp. – Ailanthus altissima – Robinia			
ps	seudoacacia			
	Acacia melanoxylon*	0	3	nev
	Eucalyptus (globulus, camaldulensis)	2	12	
Frax	rinus latifolia*			
	Fraxinus latifolia*	0	6	
Hes	perocyparis (sargentii, macnabiana)			
	Hesperocyparis sargentii	4	7	
	Hesperocyparis sargentii / Ceanothus jepsonii – Arctostaphylos spp.	17	34	rev
	Hesperocyparis sargentii / Rhododendron occidentale	1	6	rev
Hes	perocyparis macrocarpa – Pinus radiata			nev
	Hesperocyparis macrocarpa Ruderal	9	16	rev
	Pinus radiata plantations	6	15	
Noth	nolithocarpus densiflorus			
	Notholithocarpus densiflorus – Arbutus menziesii	11	31	
	Notholithocarpus densiflorus – Quercus chrysolepis	2	3	
	Notholithocarpus densiflorus / Vaccinium ovatum	2	7	

orm nce	Association	Со	All	Stat
	s muricata – Pinus radiata			
	Pinus muricata	7	13	
	Pinus muricata – (Arbutus menziesii – Notholithocarpus	27	34	rev
	densiflorus) / Vaccinium ovatum			
	Pinus muricata / Arctostaphylos glandulosa	5	5	
	Pinus muricata / Ceanothus thyrsiflorus – Baccharis	21	22	nev
	pilularis			
Plata	nus racemosa – Quercus agrifolia			
	Quercus agrifolia / Salix Iasiolepis	1	4	
	idotsuga menziesii – (Notholithocarpus densiflorus – butus menziesii)			
	Pseudotsuga menziesii – (Umbellularia californica) /	17	22	+
	Frangula californica			
	Pseudotsuga menziesii – Arbutus menziesii	5	16	
	Pseudotsuga menziesii – Chrysolepis chrysophylla –	3	7	
	Notholithocarpus densiflorus		'	
	Pseudotsuga menziesii – Notholithocarpus densiflorus –	10	14	
	Umbellularia californica / Toxicodendron diversilobum		' -	
	Pseudotsuga menziesii – Notholithocarpus densiflorus /	1	6	rev
	Vaccinium ovatum	'		
	Pseudotsuga menziesii – Quercus agrifolia	21	47	
	Pseudotsuga menziesii – Quercus chrysolepis	9	21	1
	Pseudotsuga menziesii – Umbellularia californica /	28	55	rev
	(Toxicodendron diversilobum)			
	Pseudotsuga menziesii – Umbellularia californica /	15	23	
	Polystichum munitum			
	Pseudotsuga menziesii / (Toxicodendron diversilobum)	7	16	rev
	Pseudotsuga menziesii / Baccharis pilularis	35	48	
	Pseudotsuga menziesii / Corylus cornuta / Polystichum	3	8	rev
	munitum			
	rcus (agrifolia, douglasii, garryana, kelloggii, lobata, slizeni)			
	Quercus agrifolia – Quercus garryana – Quercus kelloggii	2	15	
Quer	rcus agrifolia			
-	Quercus agrifolia – Arbutus menziesii – Umbellularia	31	57	
	californica			
	Quercus agrifolia – Arbutus menziesii / Corylus cornuta –	4	6	
	Rubus spp.	'		
	Quercus agrifolia – Quercus kelloggii	1	4	
	Quercus agrifolia – Umbellularia californica / Heteromeles	1	10	1
	arbutifolia – Quercus berberidifolia	'	'	
	Quercus agrifolia / Adenostoma fasciculatum – (Salvia	3	3	rev
	mellifera)			

ance	Association	Со	All	Sta
	Quercus agrifolia / grass	20	41	
	Quercus agrifolia / Toxicodendron diversilobum	25	63	
Que	rcus chrysolepis (tree)			
	Quercus chrysolepis – Arbutus menziesii –	3	10	re
	Notholithocarpus densiflorus var. densiflorus			
	Quercus chrysolepis – Umbellularia californica	8	14	
	Quercus chrysolepis / Quercus (wislizeni, parvula)	1	3	
Que	rcus douglasii			
	Quercus ×eplingii / Grass	8	13	
	Quercus douglasii – Quercus agrifolia*	0	7	
Que	rcus garryana (tree)			
	Quercus garryana – Umbellularia californica – Quercus (agrifolia, kelloggii)	4	38	
	Quercus garryana / (Cynosurus echinatus – Festuca californica)	3	28	
Que	rcus kelloggii			
	Quercus kelloggii – Arbutus menziesii – Quercus agrifolia	9	20	
	Quercus kelloggii – Pseudotsuga menziesii – Umbellularia californica	6	17	re
Que	rcus lobata			+
	Quercus lobata – Quercus agrifolia / grass	13	21	-
	Quercus lobata / grass	2	18	
Que	rcus lobata Riparian			ne
	Quercus lobata – Fraxinus latifolia / Vitis californica	1	6	1
	Quercus lobata – Salix lasiolepis	1	1	+
	Quercus lobata / Rubus ursinus – Rosa californica	1	5	re
Que	rcus wislizeni – Quercus parvula (tree)			
	Quercus (parvula, wislizeni) – Arbutus menziesii / Toxicodendron diversilobum	9	23	re
Salix	c gooddingii – Salix laevigata			
	Salix laevigata / (Cornus sericea – Ribes spp.) / Scirpus microcarpus – Carex spp.	2	5	re
	Salix laevigata / Salix lasiolepis	1	7	
Salix	( lucida ssp. lasiandra			
	Salix lucida ssp. lasiandra	6	21	1
Sequ	uoia sempervirens			
	Sequoia sempervirens – Acer macrophyllum – Umbellularia californica	15	36	
	Sequoia sempervirens – Arbutus menziesii / Vaccinium ovatum	8	21	re
	Sequoia sempervirens – Chrysolepis chrysophylla / Arctostaphylos glandulosa	6	9	

<u>ifeform</u>	Association	Co	All	Stat
	Sequoia sempervirens – Notholithocarpus densiflorus /	33	78	Jul
	Vaccinium ovatum	55	10	
	Sequoia sempervirens – Pseudotsuga menziesii – Notholithocarpus densiflorus	8	47	rev
	Sequoia sempervirens – Pseudotsuga menziesii – Umbellularia californica	10	17	
	Sequoia sempervirens – Umbellularia californica	24	38	
	Sequoia sempervirens / (Pteridium aquilinum) – Woodwardia fimbriata	8	16	
	Sequoia sempervirens / Polystichum munitum	4	10	
Umb	oellularia californica			
	Umbellularia californica	27	48	
	Umbellularia californica – Notholithocarpus densiflorus	12	14	
	Umbellularia californica – Quercus agrifolia / Toxicodendron diversilobum	87	131	rev
	Umbellularia californica – Quercus wislizeni	11	16	
	Umbellularia californica / Polystichum munitum	43	53	
hrublan				
Aca	cia spp. – Grevillea spp. – Leptospermum laevigatum*			nev
	Acacia (cyclops, dealbata)*	0	1	nev
Ade	nostoma fasciculatum			
	Adenostoma fasciculatum	15	28	
	Adenostoma fasciculatum – (Arctostaphylos glandulosa –	9	15	
	Ceanothus jepsonii)			
	Adenostoma fasciculatum – Diplacus aurantiacus	23	35	
Arct	ostaphylos (bakeri, montana)			nev
	Arctostaphylos montana	24	27	
	Arctostaphylos montana – Adenostoma fasciculatum	5	7	
Arct	ostaphylos (canescens, manzanita, stanfordiana)			
	Arctostaphylos canescens	2	9	
	Arctostaphylos canescens – Arctostaphylos glandulosa – Adenostoma fasciculatum	2	5	
	Arctostaphylos manzanita	9	24	
	ostaphylos (nummularia, sensitiva) – Chrysolepis arysophylla			nev
	Arctostaphylos sensitiva	22	39	
	Chrysolepis chrysophylla – Arctostaphylos glandulosa	7	8	
	Chrysolepis chrysophylla / Vaccinium ovatum	15	24	
Arct	ostaphylos glandulosa			
	Arctostaphylos glandulosa	20	27	
	Arctostaphylos glandulosa – Adenostoma fasciculatum	21	28	
	Arctostaphylos glandulosa – Adenostoma fasciculatum – Quercus wislizeni	21	23	

nce Association	Co	All	Sta
Artemisia californica – (Salvia leucophylla)			
Artemisia californica	11	34	
Artemisia californica – Diplacus aurantiacus	19	31	
Artemisia californica / Nassella (pulchra)	11	16	
Baccharis pilularis			
Baccharis pilularis	23	32	
Baccharis pilularis – (Frangula californica) – Rubus spp.	10	188	re۱
Baccharis pilularis – Artemisia californica	47	83	
Baccharis pilularis – Ceanothus thyrsiflorus	9	18	
Baccharis pilularis – Toxicodendron diversilobum	44	115	
Baccharis pilularis / (Nassella pulchra – Elymus glaucus – Bromus carinatus)	67	88	
Baccharis pilularis / Annual grass – herb	25	58	re۱
Baccharis pilularis / Carex obnupta – Juncus patens	36	47	
Baccharis pilularis / Danthonia californica	29	60	
Baccharis pilularis / Deschampsia cespitosa	13	20	1
Baccharis pilularis / Eriophyllum staechadifolium	2	28	
Frangula californica ssp. californica – Baccharis pilularis / Scrophularia californica	14	32	rev
Garrya elliptica	3	6	rev
Ceanothus cuneatus			
Ceanothus cuneatus	1	1	
Ceanothus cuneatus – Adenostoma fasciculatum	5	18	
Ceanothus thyrsiflorus			
Ceanothus thyrsiflorus – (Rubus ursinus)	26	31	
Ceanothus thyrsiflorus – Baccharis pilularis – Toxicodendron diversilobum	13	27	
Ceanothus thyrsiflorus – Vaccinium ovatum – Rubus parviflorus	2	2	
Cornus sericea*			
Cornus sericea / Salix (lasiolepis, exigua)*	0	7	
Corylus cornuta var. californica			
Corylus cornuta / Polystichum munitum	18	30	
Cytisus scoparius – Genista monspessulana – Cotoneaster spp.			
Cotoneaster (lacteus, pannosus)	1	2	ne
Cytisus scoparius	1	1	rev
Genista monspessulana	18	21	
Ulex europaeus	5	7	rev
Diplacus aurantiacus			
Diplacus (aurantiacus, puniceus)	2	3	

form ance	Association	Со	All	Stat
	gula californica – Rhododendron occidentale – Salix eweri			
	Rhododendron occidentale – Frangula californica ssp. tomentella	1	8	
Gau	Itheria shallon – Rubus (ursinus)			nev
	Gaultheria shallon – Vaccinium ovatum / Pteridium aquilinum	3	6	rev
	Holodiscus discolor – Baccharis pilularis – Rubus ursinus	5	14	rev
	Rubus parviflorus	2	8	rev
	Rubus ursinus	15	40	
Lotu	s scoparius – Lupinus albifrons – Eriodictyon spp.			
	Eriodictyon californicum / herbaceous	1	8	
	Lupinus albifrons	2	10	
Lupi	nus arboreus			
	Baccharis pilularis – Lupinus arboreus	5	8	rev
	Lupinus arboreus	30	45	
Lupi	nus chamissonis – Ericameria ericoides			
	Ericameria ericoides	2	3	
	Lupinus chamissonis	4	6	
	Lupinus chamissonis – Ericameria ericoides	24	43	
Que	rcus durata			
	Quercus durata – Adenostoma fasciculatum	4	19	
	Quercus durata – Arctostaphylos glandulosa	4	4	
	Quercus durata – Ceanothus jepsonii	2	14	
Que	rcus wislizeni – Quercus chrysolepis (shrub)			
	Quercus (parvula, wislizeni) – Arctostaphylos glandulosa	15	18	rev
	Quercus agrifolia – Quercus chrysolepis – Quercus parvula (shrub)	3	3	nev
	Quercus parvula (shrub)	5	10	rev
Rho	dodendron columbianum			
	Rhododendron columbianum – Gaultheria shallon / Carex obnupta	3	3	rev
Rub	us armeniacus – Sesbania punicea – Ficus carica*			
	Rubus armeniacus*	0	4	
Rub	us spectabilis – Morella californica			
	Morella californica – Rubus spp.	13	27	
	Rubus spectabilis	15	25	
	Sambucus racemosa – (Rubus ursinus)	3	6	nev
Salix	c exigua			
	Salix exigua	2	7	
Salix	<i>c</i> lasiolepis			
	Salix lasiolepis	8	18	
	Salix Iasiolepis – Rubus spp.	41	87	rev

ifeform Iliance	Association	Со	All	Stat
	Salix lasiolepis – Salix lucida	8	10	
Salix	k hookeriana – Salix sitchensis – Spiraea douglasii *			
	Salix sitchensis*	0	10	
Τοχί	codendron diversilobum			
	Toxicodendron diversilobum – (Baccharis pilularis)	16	53	rev
erbaced			1	
Abro	onia latifolia – Ambrosia chamissonis			
	Abronia latifolia – Calystegia soldanella – Lathyrus	3	5	
	littoralis			
	Ambrosia chamissonis	3	10	
Amn	nophila arenaria			
	Ammophila arenaria	6	12	
	Baccharis pilularis / Ammophila arenaria	10	13	rev
Atriu	plex prostrata – Cotula coronopifolia			
	Cotula coronopifolia	1	1	
Ave	na spp. – Bromus spp.			
	Avena barbata – Avena fatua	24	42	
	Brachypodium distachyon	14	17	
	Briza maxima	4	6	
	Bromus diandrus	8	13	
	Bromus hordeaceus – Erodium botrys	6	12	
	Hypochaeris glabra – Vulpia bromoides	1	2	
Azo	la (filiculoides, microphylla)			
7.201	Azolla (filiculoides, microphylla)	3	4	
Bide	ens cernua – Euthamia occidentalis – Ludwigia palustris			
	Bidens frondosa	1	2	rev
Bolk	oschoenus maritimus			
	Bolboschoenus maritimus – Sarcocornia pacifica	1	3	
Bras	ssica nigra – Centaurea (solstitialis, melitensis)			
	Brassica nigra	1	2	
	Carduus pycnocephalus – Silybum marianum	1	3	new
	Carthamus lanatus*	0	0	nev
	Raphanus sativus	5	8	
Broi	nus carinatus – Elymus glaucus			
	Bromus carinatus	27	59	
	Elymus glaucus	1	23	
	Pteridium aquilinum – Grass	16	37	
	Thermopsis californica – Bromus carinatus – Annual	7	7	
	Brome	'	'	
Cak	ile (edentula, maritima)			
	Cakile (edentula, maritima)	1	2	1
Cala	magrostis nutkaensis			

liance	Association	Со	All	Stat
	Calamagrostis nutkaensis – Carex (obnupta) – Juncus (patens)	33	39	
	Calamagrostis nutkaensis / Baccharis pilularis	15	33	
Care	x barbarae			
	Carex barbarae	3	4	
Care	x nudata*			
	Carex nudata*	0	4	
Care	x obnupta – Oenanthe sarmentosa – Scirpus			
	Argentina egedii – (Juncus Iescurii)	6	10	rev
	Carex obnupta	26	41	
	Carex obnupta– Argentina egedii	4	4	nev
	Carex obnupta – Juncus patens	15	16	
	Juncus lescurii	5	14	
	Scirpus microcarpus Pacific Coast	11	19	rev
	Oenanthe sarmentosa	4	6	
Cera	tophyllum demersum Aquatic			
	Ceratophyllum demersum Western	1	2	
Coni	um maculatum – Foeniculum vulgare			
	Conium maculatum	1	1	
	Dipsacus (fullonum, sativus)	2	3	ne
Core	throgyne filaginifolia – Eriogonum (elongatum, nudum)*			
	Eriogonum nudum*	0	2	
Corta	aderia (jubata, selloana)			
	Cortaderia (jubata, selloana)	1	2	
Cync	osurus echinatus – Arrhenatherum elatius			
	Cynosurus echinatus – (Danthonia pilosa – Nassella manicata)	2	14	
Desc	<i>champsia cespitosa – Festuca rubra</i> Brackish Salt Marsh			
	<i>Festuca rubra – (Argentina egedii)</i> Salt Marsh	1	1	nev
	champsia cespitosa – Hordeum brachyantherum – Inthonia californica			
	Deschampsia cespitosa – Danthonia californica	21	43	
	Deschampsia cespitosa – Eryngium armatum	13	30	rev
	Deschampsia cespitosa – Horkelia marinensis	5	7	rev
	Deschampsia cespitosa – Iris douglasiana	12	35	nev
	Deschampsia (cespitosa, holciformis)	4	7	rev
	Hordeum brachyantherum Lowland	6	18	rev
Disti	chlis spicata			
	Distichlis spicata – annual grasses	1	1	
	Distichlis spicata – Frankenia salina – Jaumea carnosa	20	24	
	Distichlis spicata – (Sarcocornia pacifica)	8	10	rev
Eich	hornia crassipes – Ludwigia (hexapetala, peploides)			
	Ludwigia (hexapetala, peploides)	2	6	

nce Association	Co	All	Stat
Eleocharis (acicularis, macrostachya)			
Eleocharis macrostachya	5	13	
Eriophyllum staechadifolium – Erigeron glaucus –			nev
Eriogonum latifolium			
Artemisia pycnocephala	13	23	
Erigeron glaucus – Fragaria chiloensis	3	31	nev
Eriophyllum staechadifolium – Eriogonum latifolium	6	30	nev
Eschscholzia (californica) – Lupinus (nanus)			
Bromus hordeaceus – Lupinus nanus – Trifolium spp.	6	10	
Eschscholzia californica	1	10	
Lupinus bicolor	3	3	
Festuca idahoensis – Danthonia californica			
Danthonia californica – Nassella pulchra	39	90	
Danthonia californica Coastal	10	35	rev
Festuca californica	6	11	
Festuca idahoensis – (Danthonia californica – Koeleria	27	65	rev
macrantha)			
Festuca idahoensis – Nassella pulchra	9	21	ne
Festuca idahoensis Ultramafic	2	6	
Festuca rubra	2	2	rev
Heterotheca sessiliflora – Danthonia californica	3	6	rev
Perideridia kelloggii – Danthonia californica	1	6	ne
Grindelia (stricta)			
Grindelia stricta	6	16	rev
Holcus lanatus – Anthoxanthum odoratum			
Holcus lanatus	23	34	
Holcus lanatus – Anthoxanthum odoratum	2	15	
Hydrocotyle (ranunculoides, umbellata)			
Hydrocotyle ranunculoides	2	2	
Juncus (effusus, patens) – Carex (pansa, praegracilis)			
Carex amplifolia – Carex gynodynama	1	1	ne
Carex densa	4	4	
Carex pansa	1	1	
Carex praegracilis Coastal	7	10	rev
Carex serratodens	3	10	
Carex tumulicola	4	9	ne
Juncus covillei	3	1	nev
Juncus effusus	43	55	
Juncus patens	13	16	
Juncus patens – Holcus lanatus	13	17	
Juncus patens – Juncus occidentalis	6	13	
Juncus phaeocephalus	24	37	
Lasthenia californica – Plantago erecta – Vulpia			

iance	Association	Co	All	Sta
	Hemizonia congesta – Lolium perenne	11	31	
	Lasthenia californica – Plantago erecta – Hesperevax	3	30	+
	sparsiflora			
	Lotus humistratus – Plantago erecta – Lomatium spp.	1	4	
	Plantago erecta – Lolium perenne Lichen-rocky	4	8	
	Vulpia microstachys – Plantago erecta – Calycadenia	8	19	
	(truncata, multiglandulosa)			
Last	henia glaberrima			1
	Lasthenia glaberrima – Pleuropogon californicus	1	3	
Lepi	dium latifolium – (Lactuca serriola)			1
	Lepidium latifolium	1	2	1
Leyn	nus cinereus – Leymus triticoides		<u> </u>	1
	Leymus triticoides	1	5	+
Levn	nus mollis		1	1
	Leymus mollis – Abronia latifolia – (Cakile sp.)	2	11	+
Loliu	im perenne		1	+
	Lolium perenne	17	44	+
	Lolium perenne – Hordeum marinum – Ranunculus	4	4	+
	californicus			
	Lolium perenne – Lotus corniculatus	1	6	+
Mese	embryanthemum spp. – Carpobrotus spp.		<u> </u>	+
	Carpobrotus (edulis)	8	14	+
Mim	ulus (guttatus)		1	-
	Mimulus guttatus	1	5	1
Nass	sella spp. – Melica spp.			1
	Elymus multisetus – (Eschscholzia californica – Plantago erecta)	2	27	re۱
	Melica californica	30	46	+
	Melica torreyana	15	22	re۱
	Nassella pulchra	3	4	1
	Nassella pulchra – Avena spp. – Bromus spp.	20	84	1
	Nassella pulchra – Hemizonia congesta	19	40	1
	Nassella pulchra – Lolium perenne – (Trifolium spp.)	8	17	1
	Nassella pulchra – Lolium perenne – Plantago erecta	21	55	1
	Serpentine			
Nup	har lutea			
	Nuphar lutea ssp. polysepala	2	5	
Phal	aris aquatica – Phalaris arundinacea			
	Phalaris aquatica	10	16	
	Phalaris aquatica – Avena barbata	1	1	
	pratensis – Agrostis gigantea – Agrostis stolonifera			
Poa	prateinaia – Agrostia giguntea – Agrostia stolonnera			

Lifeform Alliance	Association	Со	All	Stat
	Alisma (triviale)	3	4	new
	Polygonum (amphibium, lapathifolium)	2	4	
	Xanthium strumarium	2	4	
Sarc	ocornia pacifica (Salicornia depressa)			
	Sarcocornia pacifica – Cotula coronopifolia	1	2	
	Sarcocornia pacifica – Jaumea carnosa – Distichlis spicata	52	66	
	Sarcocornia pacifica Tidal	17	37	
	Triglochin maritima*	0	0	new
Sch	penoplectus (acutus, californicus)			
	Schoenoplectus acutus	3	10	
	Schoenoplectus californicus	10	18	1
Sed	um spathulifolium			-
	Sedum spathulifolium – Polypodium californicum / Lichen – Moss	4	6	rev
Sela	ginella (bigelovii, wallacei)			+
	Selaginella wallacei / Lichen – Moss	2	2	nev
Spar	rganium (angustifolium)			+
	Sparganium eurycarpum	4	5	rev
Spar	rtina foliosa			+
	Spartina foliosa	5	7	1
Trifo	blium variegatum			+
	Trifolium variegatum	3	3	1
Τνρ	ha (angustifolia, domingensis, latifolia)			+
	Typha (latifolia, angustifolia)	5	10	1
	Typha domingensis	1	2	+
Zost	tera (marina, pacifica) Pacific Aquatic*			nev
	Zostera marina*	0	0	nev
Sparselv	Vegetated		1	
Alliu	<i>m</i> spp. – <i>Streptanthus</i> spp. – <i>Hesperolinon</i> spp. erpentinite			new
	Allium falcifolium – Eriogonum luteolum – Streptanthus (batrachopus, morrisonii)	2	2	new
	Streptanthus glandulosus – Dudleya abramsii / Lichen – Moss	4	12	new
Dud	leya cymosa – Dudleya lanceolata / Lichen – Moss			1
	Dudleya farinosa / Lichen – Moss	6	6	new

**Table 5.** Vegetation classification at the Alliance level organized within the current USNVC hierarchy for Marin County. Two status columns for the National Vegetation Classification (NVC) and for the Manual of California Vegetation (MCV) indicate whether the alliance is newly added based upon this project (new) with modifiers for whether the alliance was merged (-m) or split (-s) from existing Alliance concepts, or whether the alliances were expanded (expand) or otherwise revised (revise) from their existing concepts. An asterisk (\*) denotes alliances that are likely present or are present but have not been sampled in the County.

Class & Su	bclass					
Formation	Division	Macrog	roup Grouj	o Alliance	NVC	MCV
1. Forest 8	Woodland					
1.B. Tempe	rate & Bore	eal Forest & Wo	odland			
1.B.1 W	arm Tempei	rate Forest & Wo	oodland			
	1.B.1.Nc.	Californian Fo	rest & Woodla	and		
		M009	Californian	Forest & Woodland		
			G195	Californian Broadleaf Forest & Woodland		
				Aesculus californica		
				Quercus (agrifolia, douglasii, garryana, kelloggii, lobata, wislizeni)		
				Quercus agrifolia		
				Quercus chrysolepis (tree)		
				Quercus douglasii		
				Quercus kelloggii		
				Quercus lobata		
				Quercus wislizeni–Quercus parvula	expand	expan
				Umbellularia californica	new-s	
			G198	Californian Conifer Forest & Woodland		
				Hesperocyparis (sargentii, macnabiana)	new-s	new-m
				Pinus muricata – Pinus radiata		
		M513	Californian	Ruderal Forest		
			G678	Californian Ruderal Forest		
				Eucalyptus spp. – Ailanthus altissima – Robinia pseudoacacia	expand	

Class & Su	bclass					
Formation	Division	Macrogroup	Group	Alliance	NVC	MCV
				Hesperocyparis macrocarpa – Pinus radiata	new	new
1.B.2 Co	ool Tempera	ite Forest & Woodland	ł			
	1.B.2.Nd	Vancouverian Fores		lland		
		M024 Van	couveriar	n Coastal Rainforest		
			G235	Californian Coastal Redwood Forest		
				Sequoia sempervirens		
		M886 Sou	thern Var	ncouverian Dry Foothill Forest & Woodland		
			G206	Cascadian Oregon White Oak - Conifer Forest & Woodland		
				Quercus garryana (tree)		
			G208	Californian Moist Coastal Mixed Evergreen Forest		
				Pseudotsuga menziesii – (Notholithocarpus densiflorus – Arbutus menziesii)		new-n
				Notholithocarpus densiflorus	new-s	
				Arbutus menziesii	new-s	
1.B.3. Te	emperate Flo	oded and Swamp Fo	rest			
	1.B.3.Nd	Western North Ame	rican Inte	rior Flooded Forest		
		M036 Inte	rior Warm	a & Cool Desert Riparian Forest		
			G797	Western Interior Riparian Forest & Woodland		
				Acer negundo		
				Platanus racemosa – Quercus agrifolia		
				Quercus lobata Riparian		new-s
				Salix gooddingii – Salix laevigata		
		M298 Inte	rior West	Ruderal Flooded & Swamp Forest & Woodland		
			G510	Interior West Ruderal Riparian Forest & Scrub		
				Rubus armeniacus - Sesbania punicea - Ficus carica*		
	1.B.3.Ng.	Vancouverian Flood	led & Swa	amp Forest		
		M035 Van	couveriar	n Flooded & Swamp Forest		
			G851	North-Central Pacific Lowland Riparian Forest		
				Acer macrophyllum – Alnus rubra		new-n
				Alnus rhombifolia		

Class & Su	bclass					
Formation	Division	Macrogroup	Group	Alliance	NVC	MCV
				Fraxinus latifolia*		
				Salix lucida ssp. lasiandra		
2. Shrub &	Herb Vege	tation				
2.B. Tempe	rate & Bore	eal Grassland & Shru	ubland			
2.B.1. M	editerranear	Scrub & Grassland				
	2.B.1.Na.	Californian Scrub &				
		M043 Cali	ifornian Cl			
			G257	Californian Xeric Chaparral		
				Adenostoma fasciculatum		
				Arctostaphylos (bakeri, montana)	new	new-m
				Arctostaphylos (canescens, manzanita, stanfordiana)	new-s	
				Ceanothus cuneatus		
			G258	Californian Maritime Chaparral		
				Arctostaphylos (nummularia, sensitiva) – Chrysolepis chrysophylla		new-m
			G261	Californian Mesic & Pre-montane Chaparral		
				Arctostaphylos glandulosa	new-s	
				Prunus ilicifolia – Heteromeles arbutifolia – Ceanothus spinosus		
				Quercus durata		
				Quercus wislizeni – Quercus chrysolepis (shrub)	new-s	new-m
		M044 Cali		pastal Scrub		
			G264	Central & Southern Californian Coastal Sage Scrub		
				Artemisia californica – (Salvia leucophylla)	revise	
			G662	Californian North Coastal & Mesic Scrub		
				Baccharis pilularis		
				Ceanothus thyrsiflorus		
				Corylus cornuta var. californica		
			<u> </u>	Toxicodendron diversilobum		
			G782	Californian Coastal-Foothill Seral Scrub		
				Diplacus aurantiacus	revise	

Class & Su	bclass					
Formation	Division	Macrogroup	Group	Alliance	NVC	MCV
			20200001111000000000000000000	Lotus scoparius – Lupinus albifrons – Eriodictyon spp.	revise	new-m
		M045 Calif	ornian Ar	nual & Perennial Grassland		
		Wi0+0 Ouli	G496	Californian Perennial Grassland		
			0400	Corethrogyne filaginifolia – Eriogonum (elongatum, nudum)*		
				Nassella spp. – Melica spp.	new-m	
			G766	Californian Annual Grassland & Forb Meadow		
				Amsinckia (menziesii, tessellata) – Phacelia spp.		
				Eschscholzia (californica) – Lupinus (nanus)		
				Lasthenia californica – Plantago erecta – Vulpia microstachys		
		M046 Cali	ornian Ru	uderal Grassland, Meadow & Scrub		
			G497	Californian Ruderal Grassland, Meadow & Scrub		
				Acacia spp. – Grevillea spp. – Leptospermum laevigatum*	new	new
				Avena spp. – Bromus spp.		
				Brassica nigra – Centaurea (solstitialis, melitensis)	revise	
				Lolium perenne		
2.B.2. Te	emperate Gra	ssland & Shrubland				
	2.B.2.Nf.	Western North Amer	rican Gras	ssland & Shrubland		
				h American Ruderal Grassland & Shrubland		
			G648	Southern Vancouverian Lowland Ruderal Grassland & Shrubland		
				Conium maculatum – Foeniculum vulgare	revise	
				Cortaderia (jubata, selloana)		
				Cynosurus echinatus – Arrhenatherum elatius	new	expand
				Cytisus scoparius – Genista monspessulana – Cotoneaster spp.	expand	expand
				Holcus lanatus – Anthoxanthum odoratum		
		M050 Sout	thern Van	couverian Lowland Grassland & Shrubland		
			G488	Southern Vancouverian Shrub & Herbaceous Bald, Bluff & Prairie		

Class & Su	ıbclass					
Formation	Division	Macrogroup	Group	Alliance	NVC	MCV
				Bromus carinatus – Elymus glaucus		
				Calamagrostis nutkaensis		
				Festuca idahoensis – Danthonia californica		new-m
				Gaultheria shallon – Rubus (ursinus)	new	new
2.B.4. Te	emperate to	Polar Scrub & Herb C	oastal Ve	egetation		
	2.B.4.Nb.	Pacific North Americ	an Coast	tal Scrub & Herb Vegetation		
		M059 Pac	ific Coast	al Beach & Dune		
			G498	North Pacific Maritime Dune & Coastal Beach		
				Leymus mollis		
			G663	Californian Coastal Beach & Dune		
				Abronia latifolia – Ambrosia chamissonis		
				Eriophyllum staechadifolium – Erigeron glaucus – Eriogonum latifolium	new-s	new-s
				Lupinus arboreus		
				Lupinus chamissonis – Ericameria ericoides	new-s	
		M511 Nort	h Pacific	Coastal Ruderal Grassland & Shrubland		
			G647	North Pacific Maritime Coastal Ruderal Dune		
				Ammophila arenaria		
				Cakile (edentula, maritima)	new	
				Mesembryanthemum – Carpobrotus spp.		
2.C. Shrub	& Herb We	tland				
2.C.2. Te	emperate to	Polar Bog & Fen				
	2.C.2.Na.	North American Bog	& Fen			
		M063 Nort	h Pacific	Bog & Fen		
			G284	North Pacific Acidic Open Bog & Fen		
				Rhododendron columbianum		
2.C.4. Te	emperate to	Polar Freshwater Mar	sh, Wet N	Meadow & Shrubland		
	2.C.4.Nb.	Western North Ame Shrubland	rican Terr	nperate & Boreal Freshwater Marsh, Wet Meadow &		
		M073 Van	couveriar	n Lowland Marsh, Wet Meadow & Shrubland		
			G322	Vancouverian Wet Shrubland		
				Cornus sericea*		

Class & Sul	bclass					
Formation	Division	Macrogroup	Group	Alliance	NVC	MCV
				Frangula californica – Rhododendron occidentale – Salix breweri	new	new-m
				Rubus spectabilis – Morella californica	expand	new-m
				Salix hookeriana – Salix sitchensis – Spiraea douglasii*		new-m
		M073 Van	couverian	Lowland Marsh, Wet Meadow & Shrubland		
			G517	Vancouverian Freshwater Wet Meadow & Marsh		
				Deschampsia cespitosa – Hordeum brachyantherum – Danthonia californica	expand	new-n
				Carex barbarae	new	
				Carex nudata*	new	
				Carex obnupta – Oenanthe sarmentosa – Scirpus microcarpus	new-m	new-n
				Juncus (effusus, patens) – Carex (pansa, praegracilis)	expand	new-r
				Mimulus (guttatus)	new-s	new-s
			G525	Temperate Pacific Freshwater Wet Mudflat		
				Bidens cernua – Euthamia occidentalis – Ludwigia palustris	expand	new
				Polygonum lapathifolium – Xanthium strumarium	new	
		M074 Wes	stern North	American Vernal Pool		
			G530	Californian Vernal Pool		
				Eleocharis (acicularis, macrostachya)	revise	new-n
				Eryngium aristulatum		
				Lasthenia glaberrima		
				Trifolium variegatum		
		M301 Wes		n American Ruderal Marsh, Wet Meadow & Shrubland		
			G524	Western North American Ruderal Marsh, Wet Meadow & Shrubland		
				Atriplex prostrata – Cotula coronopifolia	new	
				Lepidium latifolium – (Lactuca serriola)		expan
				Phalaris aquatica – Phalaris arundinacea	expand	

Class 8	Subclass					
Format	ion Division	Macrogroup	Group	Alliance	NVC	MCV
				Poa pratensis – Agrostis gigantea – Agrostis stolonifera		
		M888 Arid	West Inte	erior Freshwater Marsh		
			G531	Arid West Interior Freshwater Marsh		
				Schoenoplectus (acutus, californicus)		
				Typha (angustifolia, domingensis, latifolia)		
	2.C.4.Nc.	Southwestern North	America	n Warm Desert Freshwater Marsh & Bosque		
		M076 War	m Desert	Lowland Freshwater Marsh, Wet Meadow & Shrubland		
			G533	North American Warm Desert Riparian Low Bosque & Shrubland		
				Salix lasiolepis		
				Salix exigua		
2.C.5.	Salt Marsh					
	2.C.5.Nc.	Temperate and Bore	al Pacific	c Coastal Salt Marsh		
		M081 Nort	h Americ	an Pacific Coastal Salt Marsh		
			G499	Temperate Pacific Salt Marsh		
				Bolboschoenus maritimus		
				<i>Deschampsia cespitosa – Festuca rubra</i> Brackish Salt Marsh		new
				Distichlis spicata		new-s
				Grindelia (stricta)		
				Sarcocornia pacifica (Salicornia depressa)		
				Spartina foliosa	new-s	
	2.C.5.Nd.	North American Wes	stern Inte	rior Brackish Marsh, Playa & Shrubland		
		M082 War	m & Cool	Desert Alkali-Saline Marsh, Playa & Shrubland		
			G538	North American Desert Alkaline-Saline Marsh & Playa		
				Leymus cinereus – Leymus triticoides		
5. Aqua	atic Vegetation					
5.A. Sal	twater Aquatic	Vegetation				
	Benthic Vascu	ular Saltwater Vegetati	on			
	5.A.3.We.	Temperate Seagras	s Aquatic	Vegetation		
		M184 Tem	perate P	acific Seagrass Intertidal Vegetation		

Class &	Subclass					
Formati	on Division	Macrogr	oup Group	Alliance	NVC	MCV
			G373	Temperate Pacific Seagrass Bed		
				Zostera (marina, pacifica) Pacific Aquatic*	expand	new
5.B. Fre	shwater Aqua	atic Vegetation				
5.B.2. T	Temperate to	o Polar Freshwate	r Aquatic Vege	etation		
	5.B.2.Na	. North Americar	n Freshwater A	Aquatic Vegetation		
		M109	Western Nort	h American Freshwater Aquatic Vegetation		
			G544	Western North American Temperate Freshwater Aquatic		
				Vegetation		
				Azolla (filiculoides, microphylla)		
				Ceratophyllum demersum Aquatic		
				Hydrocotyle (ranunculoides, umbellata)		
				Nuphar lutea		
				Sparganium (angustifolium)		
		M401		an Temperate Ruderal Aquatic Vegetation		
			GXXX	North American Temperate Ruderal Aquatic Vegetation	new	
				Eichhornia crassipes – Ludwigia (hexapetala, peploides)	new	
6. Oper	n Rock Veget	ation				
6.B. Ter	nperate & Bo	real Open Rock V	egetation			
	Temperate &	Boreal Cliff, Scre	e & Other Roc	k Vegetation		
	6.B.1.Nb	. Western North	American Ten	nperate Cliff, Scree & Rock Vegetation		
		M887	Western Nort	h American Cliff, Scree & Rock Vegetation		
			G563	Californian Cliff, Scree & Rock Vegetation		
				Allium spp. – Streptanthus spp. – Hesperolinon spp. Serpentinite		new
				Dudleya cymosa – Dudleya lanceolata – Lichen/Moss		
				Sedum spathulifolium		
				Selaginella (bigelovii, wallacei)	expand	expar

# Appendix C

# **Vegetation Field Key for Marin Vegetation**

This key is for the vegetation types found in Marin County, based on the classification developed by analyzing vegetation field survey data collected for this and other relevant projects. The key is intended as a guide to field-based and image interpretation-based identification of vegetation. This key is not dichotomous; instead, it follows the hierarchy of the current United States National Vegetation Classification (USNVC), in which we are updating the state classification of *A Manual of California Vegetation* (MCV; Sawyer et al. 2009) to confirm to the revised USNVC (USNVC 2019). The USNVC hierarchy is promoted by the Federal Geographic Data Committee (FGDC), the Ecological Society of America's Vegetation Panel (FGDC 2008, Faber-Langendoen et al. 2012, 2014), and the California Department of Fish & Wildlife's Survey of California Vegetation (SCV). This key provides additions and revisions to both the USNVC and MCV, and future updates will be found online (USNVC 2019, CNPS 2020).

This key lists vegetation types starting with the current or recently updated version of the USNVC Macrogroup level and proceeding down to the Association level. The complete hierarchy for this classification is listed in the Appendix B, Vegetation Classification for Marin County, California.

Due to a high diversity of the vegetation types in the county, the key is complex. Follow the instructions in a section carefully and sequentially to arrive at the determined vegetation type. You will need to collect or refer to plant composition data that includes both species that are dominant and also those "indicator" or characteristic/diagnostic species, whose presence may cause a stand to key to a particular vegetation type. If it seems that a stand of vegetation could key to more than one type, review the descriptions (e.g., stand tables, environmental information) for each type to determine which one fits best. Note that this vegetation key may include types that are not accurately detectable in remotely sensed imagery.

#### Terms, Concepts, and Symbols used throughout the Key

*Stand*: The basic physical unit of plant communities in a landscape. It has no set size. Some vegetation stands are very small, such as certain wetland types, and some may be several square kilometers in size, such as certain forest types. A stand is defined by two main unifying characteristics:

1. It has compositional integrity. Throughout the stand, the combination of species is similar. The stand is differentiated from adjacent stands by a discernible boundary that may be abrupt or occur indistinctly along an ecological gradient.

2. It has structural integrity. It has a similar history or environmental setting that affords relatively similar horizontal and vertical spacing of plant species. For example, a hillside forest originally dominated by the same species that burned on the upper part of the slopes but not the lower would be divided into two stands. Likewise, a sparse woodland occupying a slope with very shallow rocky soils would

be considered a different stand from an adjacent slope with deeper, moister soil and a denser woodland or forest of the same species.

The compositional and structural features of a stand are often combined into a term called homogeneity. For an area to meet the definition of a stand, it must be homogeneous at the scale being considered.

United States National Vegetation Classification (USNVC): A central organizing framework for how all vegetation in the United States is inventoried and studied, from broad scale formations (biomes) to fine-scale plant communities. The purpose of the USNVC is to produce uniform statistics about vegetation resources across the nation, based on vegetation data gathered at local, regional, or national levels. The latest classification standard was published in by the FGDC (2008).

The hierarchy units in the USNVC from highest to lowest (i.e., broadest to finest) are:

Formation Class
 Formation Subclass
 Formation
 Division
 Macrogroup
 Group
 Alliance
 Association

*Alliance:* Plant communities based on dominant/diagnostic species of the uppermost or dominant stratum. Accepted alliances are part of the USNVC hierarchy. For the Marin County vegetation mapping effort, map classes are typically at the alliance level of the USNVC hierarchy (though sometimes at the Group or Macrogroup levels).

Association: The most botanically detailed or finest-scale plant community designation based on dominant species and multiple co-dominant or sub-dominant indicator species from any stratum. Associations are also part of the USNVC hierarchy. The Marin Co. map classes are not typically defined to the association level, but they are noted in the key below the Alliance to represent the variation within each alliance that has been identified during the project.

Asterisks (\*) – Those types not currently known for the study area, but that have a high potential to occur, are sometimes included in the key with an \* after the alliance or association name.

*Botanical nomenclature*: We use the PLANTS database (USDA NRCS 2020) as our standard for botanical names, including scientific names, so this information can be shared nationally with our USNVC partners. However, when a more current name has been assigned in *The Jepson Manual, second edition* (Jepson Flora Project 2020), we may substitute names by the TJM2 and a species code beginning with "2JM" is assigned. General vegetation types, such as moss and lichen, have codes beginning with the number 2 (e.g., 2MOSS).

*Plant community nomenclature*: Taxa separated by "–" are typically within the same stratum; taxa separated by "/" are in different strata.

*Cover*: The primary metric used to quantify the importance/abundance of a particular species or a particular vegetation layer within a stand. Cover is measured by estimating

the aerial extent of the living plants, or the bird's-eye view looking from above, for each category. Cover in this project uses the concept of "porosity" or foliar cover rather than "opacity" or crown cover. Thus, field crews are trained to estimate the amount of light versus shade produced by the canopy of a plant or a stratum by taking into account the amount of shade it casts excluding the openings it may have in the interstitial spaces (e.g., between leaves or branches). This is assumed to provide a more realistic estimate of the actual amount of shade cast by the individual or stratum which, in turn, relates to the actual amount of light available to individual species or strata beneath it. However, as a result, cover estimates can vary substantially between leaf-on versus leaf-off conditions. Stands dominated by deciduous species (e.g., *Aesculus californica, Toxicodendron diversilobum*) should be sampled during *leaf-on* since they will have substantially less cover when leaves are absent and may key to another type.

*Absolute cover*: The actual percentage of the surface area at a survey area covered by a species or physiognomic group (trees, shrubs, herbaceous), as in "tan oak covers 10% of the area being surveyed." Absolute cover of all species or physiognomic groups, when added together, may total greater than 100%, because this is not a proportional number and plants can overlap with each other. For example, a stand could have 25% tree cover in the upper layer, 40% shrub cover in the middle layer, and 50% herbaceous cover when surveyed on the ground. However, when aerial interpretation is being used, the maximum absolute value is 100% since lower levels of vegetation cannot be seen through the overstory on aerial photographs.

*Relative cover*: The percentage of surface area at a survey area covered by one species relative to other species within the same physiognomic stratum (tree, shrub, herbaceous) or by one stratum relative to the total vegetation cover in an area (or polygon). Thus, 50% relative cover of *Quercus douglasii* in the tree layer means that *Q. douglasii* comprises half the cover of all tree species within a stand, while 50% relative shrub cover means that shrubs make up half the cover of all vegetation within a stand. Relative cover values are proportional numbers that, when added together, total 100% for each species within a stratum or each stratum within a stand of vegetation.

*Dominance*: Dominance refers to the preponderance of vegetation cover in a stand of uniform composition and site history. It may refer to cover of an individual species as in "dominated by tan oak," or it may refer to dominance by a physiognomic group, as in "dominated by shrubs." When we use the term in the key, a species is dominant if it is in relatively high cover in each stand (e.g. relative cover exceeds 50% of a layer's total cover). See "dominance by layer," below, for further explanation.

*Strongly dominant*: A species in the dominant lifeform stratum has 60% *or* greater relative cover.

*Co-dominant*: Co-dominance refers to two or more species in a stand with similar cover. Specifically, each species has between 30% and 60% relative cover. For example, in a coastal scrub stand with 5% *Baccharis pilularis*, 4% *Frangula californica*, and 3% *Rubus ursinus* (total 13% shrub cover), technically only the *Baccharis* (5/13 = 39% relative cover) and the *Frangula* (4/13 = 31% relative cover) would be co-dominant because *Rubus* would only have 23% relative cover (3/13 = 23%).

*Characteristic/Diagnostic species:* Should be present in at least 80% of the stands of the type, with no restriction on cover. Relatively even spacing throughout the stand is important, particularly in vegetation with low total cover, since an even distribution of the diagnostic species is a much better indicator than overall cover. Characteristic species that are evenly distributed are better indicators of a type than species with higher cover and patchy distribution.

*Dominance by layer/stratum:* Tree, shrub, and herbaceous layers are considered physiognomically distinct. Alliances are usually named by the dominant and/or characteristic species of the *tallest characteristic layer* (see tree-characterized, shrub-characterized, and herb-characterized vegetation definitions below). Average covers within the dominant layer reflect the "modal" concept of the health/age/environment of a particular vegetation type. For example, a higher average cover of woody plants within a stand not recently affected by disturbance reflects a mode of general availability of water, nutrition, and equitable climate, while lower average cover under similar conditions would reflect lower availability of these things.

*Woody plant*: A vascular plant species that has a noticeably woody stem (e.g., shrubs and trees). It does not include herbaceous species with woody underground portions such as tubers, roots, or rhizomes.

*Tree*: A one-stemmed woody plant that normally grows to be greater than 5 meters tall. In some cases, trees may be multi-stemmed (ramified due to fire or other disturbance), but the height of mature plants typically exceeds 5 meters. If less than 5 meters tall, undisturbed individuals of these species are usually single stemmed. Certain species that sometimes resemble shrubs but may be trees in other areas (e.g., *Aesculus californica*) are, out of statewide tradition or by the USNVC, called trees. It behooves one to memorize which species are "traditionally" placed in one life-form or another. We use the accepted lifeforms in the USNVC or the PLANTS Database (USDA NRCS 2020) to do this.

*Tree-characterized vegetation*: Trees are evenly distributed throughout the stand. In the Mediterranean climate of the North Coast, tree-dominated alliances typically have >10% absolute tree cover, providing a consistent structural component.

*Forest*: In the USNVC, a forest is defined as a tree-dominated stand of vegetation with 60% or greater absolute cover of trees. Most forest alliances tend to have average cover of trees >60%, but individual stands under certain conditions may drop lower than 60%.

*Woodland*: In the USNVC, a woodland is defined as a tree-dominated stand of vegetation with between 25% and 60% absolute cover of trees. Most woodland alliances tend to have average cover of trees with 25-60%, but individual stands under certain conditions may drop higher or lower than this range.

*Emergent*: A plant (or vegetation layer) is considered emergent if it has low cover and rises above a layer with more cover in the stand. For example, individual *Pseudotsuga menziesii* trees may comprise an emergent tree layer of 2% cover over dense *Gaultheria shallon* and *Rubus parviflorus* in the shrub understory; the stand would be considered within the *Gaultheria shallon* – *Rubus* (*ursinus*) Shrubland Alliance because the total tree cover is <10% and the shrub cover is >10%. Medium to tall shrubs are not considered emergent over shorter shrubs, but short trees are considered emergent over tall shrubs.

*Shrub*: A multi-stemmed woody plant that is usually 0.2-5 meters tall. Definitions are blurred at the low and high ends of the height scales. At the tall end, shrubs may approach tree-size based on disturbance frequencies (e.g., old-growth re-sprouting chaparral species such as *Cercocarpus montanus*, *Fremontodendron californicum*, *Prunus ilicifolia*, and so forth, may frequently attain "tree size", but are still typically multi-stemmed and are considered shrubs in this key). At the short end, woody perennial herbs or sub-shrubs of various species are often difficult to categorize into a consistent life-form (e.g., *Eriogonum latifolium*, *Lupinus chamissonis*); in such instances, we refer to the PLANTS Database or "pick a lane" based on best available definitions.

*Sub-shrub*: A multi-stemmed plant with noticeably woody stems less than 0.5 meter tall. May be easily confused with a perennial herb or small shrub. We lump them into the "shrub" category in stand tables and descriptions of vegetation types.

*Shrub-characterized vegetation*: Shrubs, including sub-shrubs, are evenly distributed throughout the stand, providing a consistent (even if sparse) structural component; the stand cannot be characterized as a tree stand; and one or both of the following criteria are met: 1) shrubs influence the distribution or population dynamics of other plant species; 2) shrubs play an important role in ecological processes within the stand. Shrub alliances typically have at least 10% absolute shrub cover.

*Herbaceous plant*: Any species of plant that has no main woody stem development; includes grasses, forbs, and perennial species that die back each year.

*Herb-characterized vegetation*: Herbs are evenly distributed throughout the stand, providing a consistent (even if sparse) structural component, and playing an important role in ecological processes within the stand. The stand cannot be characterized as a tree or shrub stand.

*Nonvascular vegetation*: Nonvascular organisms characterize a stand, providing a consistent (even if sparse) structural component and playing an important role in ecological processes within the stand.

#### KEY TO NATURAL AND SEMI-NATURAL VEGETATION OF MARIN COUNTY

**Class A.** Vegetation dominated, co-dominated, or characterized by an even distribution of overstory trees. The tree canopy is generally greater than 10%, but may occasionally be less than 10% over a denser understory of shrubs and/or herbs = **Tree-Overstory** (Woodland / Forest) Vegetation

**Class B.** Vegetation dominated, co-dominated, or characterized by woody shrubs in the canopy. Shrubs usually have at least 10% cover. Tree species, if present, generally total less than 10% absolute cover. Herbaceous species may have higher cover than shrubs **= Shrubland Vegetation** 

**Class C.** Vegetation dominated, co-dominated, or characterized by non-woody, herbaceous species in the canopy, including grasses, graminoids, and broad-leaved herbaceous species. Shrubs, if present, usually comprise less than 10% of the vegetation cover. Trees, if present, generally comprise less than 10% cover. Sometimes vegetation is sparse (<10%) or variable in herbaceous cover on rock outcrops, open sand, and other substrates, and will key here. **= Herbaceous & Sparse Vegetation** 

#### Class A. Tree-Overstory (Woodland / Forest) Vegetation

#### Section I: Woodlands and forests dominated or characterized by needle or scaleleaved conifer trees. Includes *Hesperocyparis*, *Pinus*, *Pseudotsuga*, and *Sequoia*.

**1.** Temperate rainforest dominated or co-dominated by *Sequoia sempervirens*. Found in maritime climates with summertime fog.

#### Vancouverian Coastal Rainforest Macrogroup

#### **Californian Coastal Redwood Forest Group**

**1a.** Sequoia sempervirens dominates, co-dominates, or characterizes (rarely with as little as 5% cover) stands near streams, along all slopes and aspects, or on ridges. Associated trees include Acer macrophyllum, Notholithocarpus densiflorus, *Pseudotsuga menziesii, Torreya californica,* and *Umbellularia californica,* which are typically sub- to co-dominant but may occasionally exceed *Sequoia* in cover. *Vaccinium ovatum, Oxalis oregana,* and *Woodwardia fimbriata* may intermix in the understory.

#### Sequoia sempervirens Alliance

Sequoia sempervirens – Acer macrophyllum – Umbellularia californica Association Sequoia sempervirens – Alnus rubra / Rubus spectabilis Association\* Sequoia sempervirens – Arbutus menziesii / Vaccinium ovatum Association Sequoia sempervirens – Chrysolepis chrysophylla / Arctostaphylos glandulosa Association Sequoia sempervirens – Notholithocarpus densiflorus / Carex globosa – Iris douglasiana Association\* Sequoia sempervirens – Notholithocarpus densiflorus / Vaccinium ovatum Association Sequoia sempervirens – Notholithocarpus densiflorus / Vaccinium ovatum Sequoia sempervirens – Notholithocarpus densiflorus / Vaccinium ovatum Association

Association

Sequoia sempervirens – Pseudotsuga menziesii – Umbellularia californica Association Sequoia sempervirens – Umbellularia californica Association Sequoia sempervirens / Oxalis oregana Association\* Sequoia sempervirens / (Pteridium aquilinum) – Woodwardia fimbriata Riparian Association Sequoia sempervirens / Polystichum munitum Association

**2.** Cool-temperate coniferous forests and woodlands influenced by warm, relatively dry summers and cool rainy winters. Stands are dominated or co-dominated by *Pseudotsuga menziesii,* or *P. menziesii* in combination with *Notholithocarpus densiflorus* in the tree overstory.

#### Southern Vancouverian Dry Foothill Forest & Woodland Macrogroup

#### Southern Vancouverian Dry Douglas-fir - Madrone Forest & Woodland Group

**2a.** *Pseudotsuga menziesii* is dominant or co-dominant with *Arbutus menziesii*, *Notholithocarpus densiflorus, Quercus agrifolia, Q. chrysolepis*, or *Umbellularia californica* in the canopy. *Pseudotsuga* is typically dominant to co-dominant with *Notholithocarpus* but may occasionally be slightly sub-dominant. When *P. menziesii* co-dominates with hardwoods, key to *P. menziesii*, except when with *Quercus garryana* or *Q. kelloggii*, (see *Q. garryana* (step 4a4) or *Q. kelloggii* Alliance (step 5c4) below. Stands sampled in Marin County are typically within 5-10 km of the coast.

#### Pseudotsuga menziesii – (Notholithocarpus densiflorus – Arbutus menziesii) Alliance

Pseudotsuga menziesii – Arbutus menziesii Association Pseudotsuga menziesii – Chrysolepis chrysophylla – Notholithocarpus densiflorus Association Pseudotsuga menziesii – Notholithocarpus densiflorus – Umbellularia californica / Toxicodendron diversilobum Association Pseudotsuga menziesii – Notholithocarpus densiflorus / Vaccinium ovatum Association Pseudotsuga menziesii – Quercus agrifolia Association Pseudotsuga menziesii – Quercus chrysolepis Association Pseudotsuga menziesii – Quercus chrysolepis Association Pseudotsuga menziesii – Umbellularia californica / (Toxicodendron diversilobum) Association Pseudotsuga menziesii – Umbellularia californica) / Frangula californica Association Pseudotsuga menziesii – Umbellularia californica / Polystichum munitum Association Pseudotsuga menziesii / (Toxicodendron diversilobum) Association Pseudotsuga menziesii / (Toxicodendron diversilobum) Association Pseudotsuga menziesii / Corylus cornuta / Polystichum munitum Association Pseudotsuga menziesii / Corylus cornuta / Polystichum munitum Association

**3.** Closed cone or xerophyllic conifers, including *Hesperocyparis* spp., *Pinus attenuata, Pinus muricata*, or *Pinus radiata* is dominant or co-dominant in the overstory.

#### **Californian Forest & Woodland Macrogroup**

#### **Californian Conifer Forest & Woodland Group**

**3a.** *Hesperocyparis sargentii* dominates on slopes, ridges, or along stream benches and terraces of serpentine, volcanic, or other ultramafic substrates.

Adenostoma fasciculatum, Arctostaphylos spp., Ceanothus jepsonii, and Quercus durata are commonly found in stands.

### Hesperocyparis (sargentii, macnabiana) Alliance

**3a1.** *Hesperocyparis sargentii* dominates on slopes, ridges and terraces of serpentine, volcanic or other ultramafic substrates.

Hesperocyparis sargentii Association

**3a2.** *Hesperocyparis sargentii* dominates on ridges and upper slopes with *Arctostaphylos montana* and other shrubs such as *Ceanothus jepsonii* and *Adenostoma fasciculatum.* 

Hesperocyparis sargentii / Ceanothus jepsonii – Arctostaphylos spp. Association

**3a3.** *Hesperocyparis sargentii* dominates or co-dominates with *Umbellularia californica* in the tree canopy along stream benches in a riparian setting. *Rhododendron occidentale* and *Salix* spp. may be present in the shrub canopy. *Hesperocyparis sargentii / Rhododendron occidentale* Association

**3b.** *Pinus attenuata* dominates or co-dominates with *Quercus chrysolepis* in the tree overstory, often with moderately dense cover of shrubs such as *Arctostaphylos* spp. and *Vaccinium ovatum* in the understory. Stands are not likely in Marin Co. but are in surrounding counties.

#### Pinus attenuata Alliance\*

Pinus attenuata / Arctostaphylos (crustacea) Association\* Pinus attenuata / Arctostaphylos (manzanita, canescens) Association\*

**3c.** *Pinus muricata* is dominant or co-dominant in the tree overstory and/or regenerating tree layer. The understory may include moderate to dense cover of shrubs such as Arctostaphylos spp., Baccharis pilularis, Gaultheria shallon, *Toxicodendron diversilobum* and *Vaccinium ovatum*.

#### Pinus muricata – Pinus radiata Alliance

Pinus muricata Provisional Association Pinus muricata – (Arbutus menziesii – Notholithocarpus densiflorus) / Vaccinium ovatum Association Pinus muricata / Arctostaphylos glandulosa Provisional Association Pinus muricata / Ceanothus thyrsiflorus – Baccharis pilularis Association

**3d.** Stands dominated or co-dominated by planted or naturalized conifer species including *Hesperocyparis macrocarpa* and/or *Pinus radiata*.

#### **Californian Ruderal Forest Macrogroup**

#### **Californian Ruderal Forest Group**

Hesperocyparis macrocarpa – Pinus radiata Semi-Natural Alliance

**3d1.** *Pinus radiata* dominates the conifer canopy. Planted stands of *Pinus radiata* are found along roadsides or on slopes where they were introduced (not native to Marin Co.).

Pinus radiata plantations Provisional Semi-Natural Association

**3d2.** Planted *Hesperocyparis macrocarpa* dominates in patches or along roads. In this region of California, stands are considered semi-natural since they are not naturally occurring.

Hesperocyparis macrocarpa Ruderal Provisional Semi-Natural Association

#### Section II. Woodlands, forests, and riparian vegetation characterized and/or dominated mainly by native and non-native broad-leaved evergreen and deciduous trees. Includes species of *Aesculus*, *Acer*, *Alnus*, *Arbutus*, *Fraxinus*, *Juglans*, *Notholithocarpus*, *Populus*, *Quercus*, *Salix*, and *Umbellularia*.

**4.** Vegetation dominated, co-dominated, or characterized by one or more of the following broadleaf trees: *Acer macrophyllum*, *Arbutus menziesii*, *Chrysolepis chrysophylla*, *Notholithocarpus densiflorus*, or *Quercus garryana*.

**4a.** Broadleaf trees such as *Arbutus menziesii*, *Chrysolepis chrysophylla, Notholithocarpus densiflorus*, or *Quercus garryana* dominate, co-dominate, or characterize moist, coastal, mixed evergreen forests and woodlands. Stands of *Quercus garryana* may also occur in more interior settings, where the winters are cooler and the summers are warmer.

**4a1.** Arbutus menziesii is either dominant with sub-dominant Quercus agrifolia or is dominant to co-dominant with Quercus kelloggii and/or Umbellularia californica. Pseudotsuga menziesii, Heteromeles arbutifolia, and Toxicodendron diversilobum are often present. If Arbutus is sub- to co-dominant with Quercus agrifolia, Q. chrysolepis, or Notholithocarpus densiflorus, key to the one of these alliances instead of A. menziesii.

#### Southern Vancouverian Dry Foothill Forest & Woodland Macrogroup

#### Southern Vancouverian Dry Douglas-fir - Madrone Forest & Woodland Group

#### Arbutus menziesii Alliance

Arbutus menziesii – (Quercus agrifolia) Association Arbutus menziesii – Umbellularia californica Association

**4a2.** *Notholithocarpus densiflorus* is strongly dominant in the tree canopy or cooccurs with sub-dominant to co-dominant *Arbutus menziesii* or *Umbellularia californica*.

#### Notholithocarpus densiflorus Alliance

Notholithocarpus densiflorus – Arbutus menziesii Association Notholithocarpus densiflorus – Quercus chrysolepis Association Notholithocarpus densiflorus / Vaccinium ovatum Association

**4a3.** *Chrysolepis chrysophylla* is strongly dominant in dense, clonal stands occurring on upper slopes and ridges, often transitional between forest and chaparral. Stands occur along Mt. Tamalpais – Bolinas Ridge.

#### Californian Chaparral Macrogroup

### **Californian Maritime Chaparral Group**

# Arctostaphylos (nummularia, sensitiva) – Chrysolepis chrysophylla Alliance

Chrysolepis chrysophylla – Arctostaphylos glandulosa Association Chrysolepis chrysophylla / Vaccinium ovatum Association

**4a4.** *Quercus garryana* dominates or co-dominates with other broadleaf trees or *Pseudotsuga menziesii*. Stands are of two types: 1) relatively dense woodlands without a significant understory herb component or 2) open woodlands over moderate to dense native and non-native herbs (e.g., Cynosurus echinatus and *Festuca californica*). *Pseudotsuga menziesii*, *Umbellularia californica*, *Quercus agrifolia*, and/or *Q. kelloggii* commonly intermix, typically as sub-dominants. If two or more other species of *Quercus* are present and, collectively, they are co-dominant with *Q. garryana*, key to the *Quercus* (*agrifolia*, *douglasii*, *garryana*, *kelloggii*, *lobata*, *wislizeni*) Alliance (step 5c1).

#### Southern Vancouverian Dry Foothill Forest & Woodland Macrogroup

#### Cascadian Oregon White Oak - Conifer Forest & Woodland Group

#### Quercus garryana (tree) Alliance

Quercus garryana – Umbellularia californica – Quercus (agrifolia, kelloggii) Association Quercus garryana / (Cynosurus echinatus – Festuca californica) Association

**4b.** Acer macrophyllum dominates or co-dominates with Umbellularia californica in riparian stands, OR Umbellularia californica is dominant in riparian stands with Acer macrophyllum or Pseudotsuga menziesii characteristically present. An understory of riparian shrubs such as Rhododendron occidentale are sometimes present.

#### Vancouverian Flooded & Swamp Forest Macrogroup

#### Vancouverian Flooded & Swamp Forest Group

#### Acer macrophyllum – Alnus rubra Alliance

Acer macrophyllum / (Rubus ursinus) Association Umbellularia californica – Acer macrophyllum Association Umbellularia californica / Rhododendron occidentale Association

**5.** Vegetation dominated or co-dominated by the following broadleaf, primarily upland tree species: *Aesculus californica*, *Quercus agrifolia*, *Q. chrysolepis*, *Q. douglasii*, *Q. kelloggii*, *Q. lobata*, *Q. parvula*, *Q. wislizeni*, and/or *Umbellularia californica*.

#### **Californian Forest & Woodland Macrogroup**

#### **Californian Broadleaf Forest & Woodland Group**

**5a.** Aesculus californica dominates in open to moderately dense woodlands. If *Umbellularia californica* is present, it is sub-dominant. A variety of herbs may be found in the understory.

#### Aesculus californica Alliance

Aesculus californica – Umbellularia californica Association

**5b.** *Umbellularia californica* is either dominant or co-dominant with *Quercus agrifolia* in open to dense woodlands. Found in a variety of settings, such as streamsides, valley bottoms, coastal bluffs, inland ridges, steep north-facing slopes, rocky outcrops and post-fire landscapes. If U. californica is co-dominant with *Arbutus, Acer, or Pinus sabiniana* on serpentine, or *Pseudotsuga menziesii, Quercus chrysolepis, Q. garryana, Q. lobata, Q. kelloggii, or Sequoia, key to one of these other hardwood or conifer alliances instead. Purely riparian stands of U. californica* when it is dominant or co-dominant with *Acer macrophyllum* should be keyed to the *Acer macrophyllum – Alnus rubra* Alliance.

#### Umbellularia californica Alliance

Umbellularia californica Association Umbellularia californica – Notholithocarpus densiflorus Association Umbellularia californica – Quercus agrifolia / Toxicodendron diversilobum Association Umbellularia californica – Quercus wislizeni Association Umbellularia californica / Polystichum munitum Association

**5c.** One or more species of *Quercus* listed above (step 5), other than *Quercus garryana* (step 4a4), dominates or co-dominates in the tree overstory OR *Quercus garryana* co-dominates with two other oak species.

**5c1.** *Quercus agrifolia*, *Quercus garryana*, and/or *Quercus kelloggii* are present and these oak species typically co-dominate. Other oaks such as *Q. chrysolepis*, *Q. douglasii*, *Q. lobata* may also be present. This is a mixed type when multiple *Quercus* tree species intermix (at least three) and it is difficult to assign to an alliance defined by one oak species – also read key steps to individual oak alliances below.

#### Quercus (agrifolia, douglasii, garryana, kelloggii, lobata, wislizeni) Alliance Quercus agrifolia – Quercus garryana – Quercus kelloggii Association

**5c2.** *Quercus chrysolepis* is dominant or co-dominant with *Arbutus menziesii* or *Umbellularia californica* in the tree overstory. *Quercus wislizeni* is occasionally found as a sub-dominant tree.

#### Quercus chrysolepis (tree) Alliance

Quercus chrysolepis – Arbutus menziesii – Notholithocarpus densiflorus var. densiflorus Association Quercus chrysolepis – Umbellularia californica Association Quercus chrysolepis / Quercus (wislizeni, parvula) Association

**5c3.** *Quercus douglasii* or *Quercus ×eplingii* (the hybrid between *Q. douglasii* and *Q. garryana*) dominates or co-dominates with *Quercus agrifolia* or *Arbutus menziesii* in the tree overstory. The understory herbaceous layer is often moderately dense to dense, with a mixture of native and non-native forbs and grasses.

#### Quercus douglasii Alliance

Quercus × eplingii / Grass Provisional Association Quercus douglasii – Quercus agrifolia Association Quercus douglasii / Mixed herbaceous Association\* **5c4.** *Quercus kelloggii* or *Quercus × morehus* dominates or co-dominates with *Pseudotsuga menziesii*, *Q. agrifolia*, and/or *Umbellularia californica* in the tree overstory. *Arbutus menziesii* is often present as a sub-dominant species. Stands in Marin County are found inland, above maritime influence, often on northerly slopes.

#### Quercus kelloggii Alliance

Quercus kelloggii – Arbutus menziesii – Quercus agrifolia Association Quercus kelloggii – Pseudotsuga menziesii – Umbellularia californica Association

**5c5.** *Quercus lobata* dominates or co-dominates with *Fraxinus latifolia, Quercus agrifolia, Salix lasiolepis,* and/or *Umbellularia californica* in the tree overstory. Stands are typically found along valley bottoms and lower slopes on seasonally saturated soils that may flood intermittently. Common understory shrubs include *Rosa californica, Rubus* spp., and *Toxicodendron diversilobum*.

#### Quercus lobata Riparian Alliance

Quercus lobata – Fraxinus latifolia / Vitis californica Association Quercus lobata / Rubus ursinus – Rosa californica Association Quercus lobata – Salix lasiolepis Association

**5c6.** *Quercus lobata* dominates or co-dominates with *Quercus agrifolia* and/or *Umbellularia californica* in the tree overstory in an upland habitat. Stands are typically found on slopes and summit valleys with an open grassy understory and *Toxicodendron diversilobum* is a common understory shrub.

#### **Quercus lobata Alliance**

Quercus lobata – Quercus agrifolia / Grass Association Quercus lobata / Grass Association

**5c7.** *Quercus agrifolia, Q. parvula, Q. wislizeni* or other *Quercus* spp. dominates and/or co-dominates as a shrub or regenerating tree, co-occurring with *Umbellularia, Adenostoma*, and a variety of other shrubs that prefer more mesic, northerly exposures. *Quercus parvula* and *Q. wislizeni* are not always morphologically distinct.

#### Quercus wislizeni – Quercus chrysolepis (shrub) Alliance

Quercus agrifolia – Quercus chrysolepis – Quercus parvula (shrub) Provisional Association Quercus parvula (shrub) Provisional Association Quercus (parvula, wislizeni) – Arctostaphylos glandulosa Association

**5c8.** The tree form of *Quercus parvula* and/or *Q. wislizeni* dominates or codominates in the tree canopy, often with *Arbutus menziesii*, *Pseudotsuga menziesii*, and/or *Umbellularia californica*. If the oaks have a shrubby habit or are regenerating and intermixing with a variety of other shrub species, key to the *Quercus wislizeni* – *Quercus chrysolepis* (shrub) Alliance above and in step 9b.

#### Quercus wislizeni - Quercus parvula (tree) Alliance

Quercus (parvula, wislizeni) – Arbutus menziesii / Toxicodendron diversilobum Association **5c9.** *Quercus agrifolia* dominates or co-dominates with *Arbutus menziesii* in the tree canopy. If *Q. douglasii* (or hybrid *Q. ×eplingii*), *Q. kelloggii*, *Q. lobata*, or *Umbellularia californica* is co-dominant to dominant, key to one of these other alliances instead of *Q. agrifolia*. The understory herbaceous layer often contains a mixture of native and non-native herbs and/or shrubs.

#### Quercus agrifolia Alliance

Quercus agrifolia – Arbutus menziesii – Umbellularia californica Association Quercus agrifolia – Arbutus menziesii / Corylus cornuta – Rubus spp. Association Quercus agrifolia – Quercus kelloggii Association Quercus agrifolia – Umbellularia californica / Heteromeles arbutifolia – Quercus berberidifolia Association Quercus agrifolia / Adenostoma fasciculatum – (Salvia mellifera) Association Quercus agrifolia / Grass Association Quercus agrifolia / Toxicodendron diversilobum Association

**6.** Acer negundo, Juglans hindsii, Populus fremontii, Quercus agrifolia, or Salix *laevigata* is dominant, co-dominant or characteristic in permanently moist or riparian settings, where sub-surface water is available all year. Nearby upland vegetation is often dominated by broadleaf evergreen or deciduous trees, as opposed to conifers.

# Interior Warm & Cool Desert Riparian Forest Macrogroup

# Western Interior Riparian Forest & Woodland Group

**6a.** *Acer negundo* dominates in the tree overstory, often along major streams and rivers, with other riparian plants such as *Fraxinus*, *Populus*, *Rubus*, and *Salix*. Stands are considered rare in the state and may be small and monospecific.

#### Acer negundo Alliance

Acer negundo / (Rubus ursinus) Association

**6b.** *Salix laevigata* dominates along streams, rivers, ditches, floodplains, and lake edges. Associated trees and shrubs include *Alnus rhombifolia*, *Populus fremontii*, *Quercus agrifolia*, *Rubus*, *Salix*, and others.

# Salix gooddingii – Salix laevigata Alliance

Salix laevigata – (Cornus sericea – Ribes spp.) / Scirpus microcarpus – Carex spp. Association Salix laevigata / Salix lasiolepis Association

**6c.** *Juglans hindsii* or hybrids dominate in stands along riparian corridors, floodplains, and terraces. Other riparian species may be present, including *Acer*, *Fraxinus*, and *Rubus*. Stands are not likely in Marin Co. but are in surrounding counties.

# Juglans hindsii and Hybrids Special Stands and Semi-Natural Alliance\*

**6d.** *Populus fremontii* dominates or co-dominates with *Acer negundo*, *Juglans*, and/or *Salix*, sometimes with *Populus* having as little as 5% absolute cover. If *Juglans hindsi* is dominant, but Populus has at least 20% relative cover in the tree layer, key here. Stands are not likely in Marin Co. but are in surrounding counties.

# Populus fremontii – Fraxinus velutina – Salix gooddingii Alliance\*

**6e.** *Quercus agrifolia* dominates in a riparian setting, often with *Salix* spp. and *Toxicodendron diversilobum*.

#### Platanus racemosa – Quercus agrifolia Alliance Quercus agrifolia / Salix lasiolepis Association

**7.** Alnus rhombifolia, Alnus rubra, Acer macrophyllum, Fraxinus latifolia, Quercus lobata, and/or Salix lucida are dominant, co-dominant, or characteristic of broadleaf riparian tree vegetation. Stands are more likely to occur near cool temperate coniferous forests, unlike vegetation of the Southwestern North American Riparian, Flooded and Swamp Forest Macrogroup described above. Found along riparian corridors, incised canyons, seeps, stream banks, mid-channel bars, floodplains, and terraces

#### Vancouverian Flooded & Swamp Forest Macrogroup

#### North-Central Pacific Lowland Riparian Forest Group

**7a.** Alnus rhombifolia dominates or co-dominates with Acer macrophyllum or Umbellularia californica in the tree overstory. Umbellularia californica may be higher in cover, though stands for this type will often have other riparian trees along with Alnus rhombifolia to be classed here. If Fraxinus latifolia is co-dominant, key to the Fraxinus latifolia Alliance below. A variety of shrubs and herbs may be found in the understory, including Rubus, Toxicodendron, and numerous ferns. Careful identification of alder stands closer to the coast is necessary to differentiate from A. rubra stands.

#### Alnus rhombifolia Alliance

Alnus rhombifolia – Acer macrophyllum Association\* Alnus rhombifolia – Umbellularia californica – (Quercus chrysolepis) Association

**7b.** *Alnus rubra* dominates in the tree canopy in riparian settings, typically within a few miles of the coast. The understory is often comprised of one-to-many species of *Rubus, Salix lasiolepis,* and *Sambucus racemosa*, which sometimes exceed *Alnus* in cover. If *Salix lucida* is co-dominant, key to that *Salix* alliance. *Alnus rubra* stands were encountered in riparian or swampy bottomlands but can also occur along rocky streambeds in similar settings to *A. rhombifolia* stands. Careful identification of the *Alnus* species is important closer to the coast.

#### Acer macrophyllum – Alnus rubra Alliance

Alnus rubra / Rubus spectabilis – Sambucus racemosa Association Alnus rubra / Salix Iasiolepis – Rubus spp. Association

**7c.** Acer macrophyllum dominates or co-dominates with Umbellularia californica or, occasionally, Fraxinus latifolia in riparian or, occasionally, upland stands. *Pseudotsuga menziesii, Quercus agrifolia* and *Q. chrysolepis* may intermix. Acer stands can be found farther than 10 miles from the coast or in the interior part of the county, usually in low-lying, rocky, steep canyons.

#### Acer macrophyllum – Alnus rubra Alliance

Acer macrophyllum Association

**7d.** *Salix lucida* ssp. *lasiandra* dominates in the overstory, sometimes with higher or similar cover by shrubs in the understory, such as *Rubus* spp. and *Salix* 

*lasiolepis*. Sometimes *Alnus rubra* may be co-dominant with *S. lucida,* and adjacent stands may be dominated by *Alnus* spp., *Quercus agrifolia* or conifers.

# Salix lucida ssp. lasiandra Alliance

Salix lucida ssp. lasiandra Association

**7e.** *Fraxinus latifolia* dominates or co-dominates with *Alnus rhombifolia* or *Umbellularia californica* in the tree overstory. Stands not sampled but occur infrequently in Marin County.

#### Fraxinus latifolia Alliance\*

Fraxinus latifolia Association\*

**7f.** *Quercus lobata* dominates or co-dominates with *Fraxinus latifolia, Quercus agrifolia, Salix lasiolepis,* and/or *Umbellularia californica* in the tree overstory. Stands are typically found along valley bottoms and lower slopes on seasonally saturated soils that may flood intermittently. Common understory shrubs include *Rosa californica, Rubus* spp., and *Toxicodendron diversilobum*.

#### Quercus lobata Riparian Alliance

Quercus lobata – Fraxinus latifolia / Vitis californica Association Quercus lobata / Rubus ursinus – Rosa californica Association Quercus lobata – Salix lasiolepis Association

**8.** A tree species of *Eucalyptus, Acacia melanoxylon,* or *Ailanthus altissima* dominates in planted or naturalized stands. Often found in groves, windbreaks, uplands, and along stream courses. Stands were observed but rarely sampled in Marin County. For shrubby species of *Acacia*, see the Naturalized Non-Native Mediterranean Scrub Group in Section II, 5d2.

#### Californian Ruderal Forest Macrogroup and Group

# Eucalyptus spp. – Ailanthus altissima – Robinia pseudoacacia Semi-Natural Alliance

*Eucalyptus (globulus, camaldulensis)* Semi-Natural Association *Ailanthus altissima* Semi-Natural Association\* *Acacia melanoxylon* Provisional Semi-Natural Association\*

#### **Class B. Shrubland Vegetation**

Section I. Riparian or moist hillside settings with vegetation dominated or codominated by shrubs and vines. Includes *Frangula californica* (including all subspecies), *Lonicera involucrata, Morella californica, Rhododendron occidentale, Rubus armeniacus, R. spectabilis, Salix breweri, S. exigua, S. lasiolepis, S. melanopsis, S. sitchensis,* and/or *Sambucus racemosa.* \*Note: if *Rubus ursinus* or *R. parviflorus* dominates, key to the *Gaultheria shallon – Rubus* (ursinus) Alliance in Section II below (step 5b4).

**1.** Non-native shrub *Rubus armeniacus, Rosa eglanteria* or *Delairea odorata* is strongly dominant in riparian sites, mesic clearings, disturbed areas and stock ponds.

#### Interior West Ruderal Flooded & Swamp Forest & Woodland Macrogroup

#### Interior West Ruderal Riparian Forest & Scrub Group

Rubus armeniacus – Sesbania punicea – Ficus carica Semi-Natural Alliance\* Rubus armeniacus Semi-Natural Association\*

**2.** Lonicera involucrata, Morella californica, Rubus spectabilis, Salix sitchensis, Sambucus racemosa, and/or Rhododendron columbianum dominate or co-dominate with other Rubus spp.

**2a.** Vegetation dominated or co-dominated by *Morella californica* and/or *Rubus spectabilis*. Stands may be small and are generally found close to the coast on moist or wet soils, ravines, and riparian areas.

#### Vancouverian Lowland Marsh, Wet Meadow & Shrubland Macrogroup

#### Vancouverian Wet Shrubland Group

#### Rubus spectabilis – Morella californica Alliance

*Morella californica – Rubus* spp. Provisional Association *Rubus spectabilis* Association

**2b.** *Sambucus racemosa* dominates in the shrub overstory, often preferring riparian streams, seeps along slopes, and moist post-fire slopes where there was past disturbance.

#### Rubus spectabilis – Morella californica Alliance

Sambucus racemosa – (Rubus ursinus) Provisional Association

**2c.** *Salix sitchensis* dominates or co-dominates with *S. lasiolepis* along coastal or low elevation streams, lagoons. A variety of sub-dominant trees and shrubs may be present, including *Alnus*, *Morella*, and *Rubus*.

#### Salix hookeriana – Salix sitchensis – Spiraea douglasii Alliance\*

Salix sitchensis Provisional Association\*

2d. Cornus sericea is dominant in the shrub layer. Emergent riparian trees and shrubs such as Rubus ursinus and Toxicodendron diversilobum are often present. Cornus sericea Alliance\*

Cornus sericea - Salix (lasiolepis, exigua) Association\*

**2e.** *Rhododendron columbianum* is dominant in the shrub layer. This is a rare type, typically in wetland seeps and fens along the coast, though one stand was

sampled in a small riparian channel. Other unsampled fen types in Marin County may include species such as *Carex utriculata, C. echinata, C. simulata, C. exsiccata,* and/or *C. pellita*.

#### North Pacific Bog & Fen Macrogroup

#### North Pacific Acidic Open Bog & Fen Group

Rhododendron columbianum Alliance

Rhododendron columbianum – Gaultheria shallon / Carex obnupta Association

**3.** Frangula californica, Rhododendron occidentale, Salix breweri, S. exigua, S. lasiolepis, and/or S. melanopsis, dominant or co-dominant with Baccharis pilularis or Rubus spp.

**3a.** *Frangula californica* and/or *Rhododendron occidentale* dominate or codominate with *Rubus*. Stands are found along springs, seeps, and ravines in wetland and riparian settings, often on sedimentary and serpentine substrates that retain water much of the year. If *Frangula californica* is dominant in upland settings along with *Baccharis pilularis* or other upland plants, key to the *Baccharis* alliance (Section II.5b.)

#### Vancouverian Lowland Marsh, Wet Meadow & Shrubland Macrogroup

#### Vancouverian Wet Shrubland Group

Frangula californica – Rhododendron occidentale – Salix breweri Alliance Rhododendron occidentale – Frangula californica ssp. tomentella Provisional Association

**3b.** *Salix exigua* or *S. lasiolepis* dominates or co-dominates along streams banks and benches, rivers, or close to springs.

# Southwestern North American Warm Desert Freshwater Marsh & Bosque Macrogroup

#### Warm Desert Lowland Freshwater Marsh, Wet Meadow & Shrubland Group

**3b1.** *Salix exigua* dominates along rivers and streams, or close to springs. They are often the first plants to colonize bars and cut banks, followed later by trees such as *Acer* and *Salix* spp.

# Salix exigua Alliance

Salix exigua Association

**3b2.** Salix lasiolepis dominates or co-dominates with *Rubus* along stream banks and benches, slope seeps, and drainage stringers. Emergent riparian trees are often present, such as *Acer*, *Alnus*, *Fraxinus*, *Salix*, and others.

#### Salix lasiolepis Alliance

Salix lasiolepis Association Salix lasiolepis – Rubus spp. Association Salix lasiolepis – Salix lucida Association

Section II. Coastal scrub, dune/bluff, and disturbance-following vegetation dominated or co-dominated by drought-deciduous or seral (both deciduous and

evergreen) shrubs. Includes Artemisia californica, Baccharis pilularis, Ceanothus thyrsiflorus, Corylus cornuta, Ericameria ericoides, Eriodictyon californicum, Eriogonum fasciculatum, Frangula californica, Garrya elliptica, Gaultheria shallon, Holodiscus discolor, Lupinus albifrons, L. arboreus, L. chamissonis, Rubus ursinus, and Toxicodendron diversilobum. Resprouting, deep-rooted, sclerophyllous shrubs may at times be characteristic, but not dominant.

**4.** *Ericameria ericoides, Lupinus arboreus,* and/or *L. chamissonis* are dominant, codominant, or characteristic (sometimes with as little as 5% cover) in the shrub overstory on coastal dunes or bluffs. A variety of herbs, including many of the following nonnatives, may be present with high cover in the understory: *Bromus diandrus, Carduus, Holcus, Rumex acetosella,* and *Vulpia bromoides.* 

#### Pacific Coastal Beach & Dune Macrogroup

#### Californian Coastal Beach & Dune Group

**4a.** *Lupinus arboreus* dominates or co-dominates with *Baccharis pilularis* and/or *Rubus ursinus,* often with high cover of grasses including *Bromus diandrus, Holcus lanatus, Lolium perenne, Vulpia bromoides,* and other non-native herbaceous species.

#### Lupinus arboreus Alliance

*Lupinus arboreus* Association *Baccharis pilularis – Lupinus arboreus* Association

**4b.** *Ericameria ericoides* and/or *Lupinus chamissonis* dominate as individuals or in combination as co-dominants with *Baccharis pilularis* or *Lupinus arboreus*.

#### Lupinus chamissonis – Ericameria ericoides Alliance

*Ericameria ericoides* Association *Lupinus chamissonis* Association *Lupinus chamissonis – Ericameria ericoides* Association

**5.** Shrublands dominated or co-dominated by native, disturbance-following, naturalized, or planted species including *Artemisia californica, Baccharis pilularis, Ceanothus thyrsiflorus, Cistus, Cytisus, Eriodictyon californicum, Eriogonum fasciculatum, Gaultheria shallon, Genista, Heterotheca sessiliflora, Lupinus albifrons, Rubus parviflorus, R. ursinus, Toxicodendron diversilobum, and/or Ulex europaeus.* 

#### Californian Coastal Scrub Macrogroup

**5a.** *Diplacus aurantiacus, Eriodictyon californicum*, or *Lupinus albifrons* dominates in the overstory.

#### Californian Coastal-Foothill Seral Scrub Group

**5a1.** Eriodictyon californicum, Lotus scoparius, Pickeringia montana, or Lupinus albifrons dominates or co-dominates with other seral scrub, often in stands that are open and/or display recent evidence of fire or other disturbance such as road cuts. Other coastal scrub may be present at lower cover, including Artemisia californica, Baccharis pilularis, and Toxicodendron diversilobum. The understory may be composed of mixed native and non-native herbs, which sometimes have higher cover than the overstory shrubs.

Lotus scoparius – Lupinus albifrons – Eriodictyon spp. Alliance Eriodictyon californicum / Herbaceous Association Lupinus albifrons Association

5a2. Diplacus aurantiacus dominates often on steep slopes and ridgetops. Other coastal scrub may be present at lower cover. If D. aurantiacus is co-dominant with Adenostoma fasciculatum or Artemisia californica, see those respective alliances.

#### Diplacus aurantiacus Alliance

Diplacus (aurantiacus, puniceus) Association

5b. Baccharis pilularis, Ceanothus incanus, C. thyrsiflorus, Corylus cornuta, Frangula californica, Garrya elliptica, Gaultheria shallon, Holodiscus discolor, Rubus parviflorus, R. ursinus, and/or Toxicodendron diversilobum dominate or co-dominate as shrubs. Shrubs are typically evergreen or winter-deciduous, not sclerophyllous or drought-deciduous species. Found along cool, coastal strips or on sheltered inland draws and lower slopes, where species are tolerant of disturbance and trees tend to be excluded.

#### California North Coastal & Mesic Scrub Group

**5b1.** Baccharis pilularis dominates or co-dominates with Frangula californica. Toxicodendron diversilobum, or Rubus spp. in the shrub overstory. If Calamagrostis nutkaensis or Carex obnupta is co-dominant with B. pilularis, key to the C. nutkaensis Alliance (see Class C, step 9c3a). If stands have greater cover of Artemisia californica, Ceanothus thyrsiflorus or Toxicodendron diversilobum than Baccharis pilularis, key to those respective alliances. A variety of native and non-native forbs and grasses may intermix in the herbaceous layer, sometimes with higher cover than *Baccharis* – including *Avena*, *Bromus*, Danthonia, Deschampsia, Elymus glaucus, Festuca, Hypochaeris, Nassella pulchra, and others.

#### **Baccharis pilularis Alliance**

Baccharis pilularis Association Baccharis pilularis – Artemisia californica Association Baccharis pilularis – Ceanothus thyrsiflorus Association Baccharis pilularis – (Frangula californica) – Rubus spp. Association Baccharis pilularis – Toxicodendron diversilobum Association Baccharis pilularis / (Nassella pulchra – Elymus glaucus – Bromus carinatus) Association Baccharis pilularis / Annual Grass - Herb Association Baccharis pilularis / Carex obnupta – Juncus patens Provisional Association Baccharis pilularis / Danthonia californica Association Baccharis pilularis / Deschampsia cespitosa Association

Baccharis pilularis / Eriophyllum staechadifolium Association

**5b2.** Frangula californica dominates or co-dominates with Baccharis pilularis. Morella californica, Oemleria cerasiformis, and/or Toxicodendron diversilobum in the shrub overstory. Stands occur in upland coastal bluff on mesic slopes, related to stands of Baccharis pilularis. (also see Class B. 3a above)...

#### **Baccharis pilularis Alliance**

Frangula californica ssp. californica – Baccharis pilularis / Scrophularia californica Association

**5b3.** *Ceanothus thyrsiflorus* dominates in the overstory shrub layer, often with moderately dense cover. *Diplacus aurantiacus, Heteromeles, Pseudotsuga menziesii, Quercus wislizeni*, and other species may intermix as sub-dominants in the shrub and tree layers. If *Baccharis pilularis* is present, *Ceanothus thyrsiflorus* is greater in cover. Additionally, stands of *Ceanothus incanus* are included in the *C. thyrsiflorus* Alliance since they are more limited in distribution and are ecologically similar to *C. thyrsiflorus*.

### Ceanothus thyrsiflorus Alliance

Ceanothus incanus\* Ceanothus thyrsiflorus – (Rubus ursinus) Association Ceanothus thyrsiflorus – Baccharis pilularis – Toxicodendron diversilobum Association Ceanothus thyrsiflorus – Vaccinium ovatum – Rubus parviflorus Association

**5b4.** *Gaultheria shallon, Rubus parviflorus,* and/or *R. ursinus* dominate or codominate with *Anthoxanthum odoratum, Baccharis pilularis, Holcus lanatus,* or *Toxicodendron diversilobum* on hillslopes, rock outcrops, coastal bluffs, or flats.

#### Gaultheria shallon – Rubus (ursinus) Alliance Gaultheria shallon – Vaccinium ovatum / Pteridium aquilinum Provisional Association Holodiscus discolor – Baccharis pilularis – Rubus ursinus Association Rubus parviflorus Association Rubus ursinus Association

**5b5.** *Toxicodendron diversilobum* dominates, sometimes intermixing with subdominant *Baccharis pilularis* and *Rubus* spp. If *B. pilularis* is present and greater than 50% relative cover, key to the *Baccharis pilularis* Alliance (step 5b1). For this project, stands were encountered close to the coast, although they are likely to occur inland as well.

#### Toxicodendron diversilobum Alliance

Toxicodendron diversilobum – (Baccharis pilularis) Association

**5b6.** *Corylus cornuta* dominates or co-dominates with *Baccharis pilularis* and other shrubs as a medium-tall scrub on steep concave slopes with northern to eastern exposures surrounded by *Pseudotsuga menziesii*. Other shrubs may include *Baccharis pilularis, Frangula californica, Rubus ursinus, Vaccinium ovatum,* and *Toxicodendron diversilobum*. Stands occur in the southern portion of Inverness Ridge.

#### Corylus cornuta var. californica Alliance

Corylus cornuta / Polystichum munitum Association

**5b7.** *Garrya elliptica* dominates with other shrubs such as *Baccharis pilularis* and *Toxicodendron diversilobum* as well as herbaceous species such as *Polystichum munitum*. Emergent trees may be present at low cover, including *Umbellularia californica*.

#### Baccharis pilularis Alliance

#### Garrya elliptica Provisional Association

**5c.** Artemisia californica dominates and may intermix with Baccharis pilularis, Diplacus aurantiacus, and/or Toxicodendron diversilobum. If Baccharis pilularis is present, Artemisia californica is greater in cover for this alliance.

#### Central & Southern Californian Coastal Sage Scrub Group

Artemisia californica – (Salvia leucophylla) Alliance Artemisia californica Association Artemisia californica – Diplacus aurantiacus Association Artemisia californica / Nassella (pulchra) Association

**5d.** Albizia lophantha, Cistus, Cotoneaster, Cytisus scoparius, Eriogonum fasciculatum, Genista monspessulana, Grevillea, Helichrysum petiolare, Rosa rubiginosa, Ulex, or other Mediterranean shrubs not native to Marin County dominates in naturalized or planted stands. May be found invading disturbed areas, grasslands, or forest openings.

**5d1.** *Cistus* spp., *Cotoneaster* spp., *Cytisus scoparius, Erica* spp., *Genista monspessulana, Ulex europaeus,* or other broom plants dominate in the shrub overstory. Fire promotes broom invasions in woodland settings; however, broom or other non-native Mediterranean scrub may invade coastal grasslands without fire.

#### Southern Vancouverian Lowland Ruderal Grassland & Shrubland Group

#### Cytisus scoparius – Genista monspessulana – Cotoneaster spp. Semi-Natural Alliance

Cotoneaster (lacteus, pannosus) Provisional Semi-Natural Association Cytisus scoparius Provisional Semi-Natural Association Genista monspessulana Semi-Natural Association Ulex europaeus Provisional Semi-Natural Association

**5d2.** A non-native Acacia, Albizia lophantha, Grevillea, and/or Leptospermum laevigatum dominates or co-dominate together in the shrub or low tree canopy. If Acacia melanoxylon is dominant, key to the Eucalyptus spp. – Ailanthus altissima – Robinia pseudoacacia Semi-Natural Alliance. Stands are scattered in Marin Co. invading coastal bluffs as shrubs or multi-trunked small trees.

#### Californian Ruderal Grassland, Meadow & Scrub Group

Acacia spp. – Grevillea spp. – Leptospermum laevigatum Semi-Natural Alliance\* Acacia (cyclops, dealbata) Association\*

**5d3.** *Helichrysum petiolare, Maytenus boaria, Rosa eglanteria, R. rubiginosa, Pittosporum,* or other non-native shrubs dominant in open to dense stands, where they are often invading coastal grasslands.

Californian Ruderal Grassland, Meadow & Scrub Group (key to group level only)

Section III. Shrub vegetation dominated by evergreen sclerophyll-leaved species, including many that have developed growth strategies driven by a Mediterranean climate. Most of the core diagnostic species are endemic to California, including

# Adenostoma, Arctostaphylos, Ceanothus cuneatus, C. oliganthus, Cercocarpus montanus, Chrysolepis chrysophylla, Quercus berberidifolia, Q. durata, and shrubby Q. wislizeni.

#### Californian Chaparral Macrogroup

**6.** Arctostaphylos sensitiva, A. virgata, Chrysolepis chrysophylla var. minor or Vaccinium ovatum dominates or co-dominates in maritime chaparral stands. Pinus muricata and Pteridium aquilinum are often present. Stands are often transitional between forest and chaparral.

#### Californian Maritime Chaparral Group

#### Arctostaphylos (nummularia, sensitiva) – Chrysolepis chrysophylla Alliance

Arctostaphylos sensitiva Association Chrysolepis chrysophylla – Arctostaphylos glandulosa Association Chrysolepis chrysophylla / Vaccinium ovatum Association

**7.** *Cercocarpus montanus, Prunus ilicifolia, Prunus virginiana,* and/or *Quercus berberidifolia* dominate or co-dominate with *Adenostoma fasciculatum*. Stands are mostly found inland from the coastal fog belt and are often composed of large shrubs occupying mesic sites such as north-facing slopes, concavities, and toeslopes with well-drained soils.

#### Californian Mesic & Pre-Montane Chaparral Group

**7a.** *Cercocarpus montanus* dominates or co-dominates with *Adenostoma fasciculatum*. *Diplacus aurantiacus* and *Toxicodendron diversilobum* are often present. Stands are not likely in Marin Co. but are in surrounding counties.

#### Cercocarpus montanus Alliance\*

**7b.** *Quercus berberidifolia* dominates or co-dominates with *Adenostoma fasciculatum, Cercocarpus montanus* and/or other chaparral shrubs. Stands are not likely in Marin Co. but are in surrounding counties.

#### **Quercus berberidifolia Alliance\***

**7c.** *Heteromeles arbutifolia, Prunus ilicifolia,* and/or *Prunus virginiana* dominates or co-dominates in the shrub layer with *Baccharis pilularis,* and/or *Toxicodendron diversilobum. Sanicula crassicaulis* and other herbs such as *Clinopodium douglasii* may be present to abundant in the understory.

#### Prunus ilicifolia – Heteromeles arbutifolia – Ceanothus spinosus Alliance

**8.** *Arctostaphylos montana*, *Ceanothus jepsonii*, and/or *Quercus durata* dominate or co-dominate in shrub vegetation restricted to or adapted to ultramafic soils and substrates (e.g., serpentine, gabbro).

**8a.** Arctostaphylos montana, a serpentine endemic, dominates or co-dominates with Adenostoma fasciculatum and/or Quercus durata in the shrub overstory, often on upper slopes, flats and ridges. Ceanothus jepsonii, Hesperocyparis sargentii, Heteromeles arbutifolia, and Calamagrostis ophitidis are commonly present.

#### **Californian Xeric Chaparral Group**

#### Arctostaphylos (bakeri, montana) Alliance

Arctostaphylos montana Association Arctostaphylos montana – Adenostoma fasciculatum Association

**8b.** *Quercus durata* dominates or co-dominates with *Adenostoma fasciculatum, Arctostaphylos glandulosa* or *Ceanothus jepsonii* on ultramafic soils. *Ceanothus jepsonii* may occasionally exceed *Q. durata* in cover when present. *Heteromeles arbutifolia* and/or *Umbellularia californica* are often present in stands.

#### Californian Mesic & Pre-Montane Chaparral Group

#### Quercus durata Alliance

Quercus durata – Adenostoma fasciculatum Provisional Association Quercus durata – Arctostaphylos glandulosa Association Quercus durata – Ceanothus jepsonii Association

**9.** Ceanothus oliganthus, Quercus wislizeni var. frutescens, Q. parvula, and/or *Arctostaphylos glandulosa* dominate or co-dominate in the shrub overstory. These shrublands are more frost tolerant and typically found at higher, cooler, or more mesic sites than the California Xeric Chaparral Group.

#### Californian Mesic & Pre-Montane Chaparral Group

**9a.** Ceanothus oliganthus dominates in shrublands that are often found in localized patches following fires. If *Quercus wislizeni* is co-dominant, key to the *Quercus wislizeni* – *Quercus chrysolepis* (shrub) Alliance directly below.

### Ceanothus (oliganthus, tomentosus) Alliance\*

Ceanothus oliganthus Association\*

**9b.** *Quercus agrifolia, Q. parvula, Q. wislizeni* or other *Quercus* spp. dominate and/or co-dominate as shrubby regenerating trees or short trees, co-occurring with *Umbellularia, Adenostoma*, and a variety of other shrubs that prefer more mesic, northerly exposures. *Quercus parvula* and *Q. wislizeni* are not always morphologically distinct. When *Q. wislizeni* or *Q. parvula* dominates or co-dominates as an overstory tree, key to the *Quercus wislizeni – Quercus parvula* (tree) Alliance. *Umbellularia californica* is often emergent, while a variety of thick-and soft-leaved shrubs intermix as sub-dominants.

#### Quercus wislizeni – Quercus chrysolepis (shrub) Alliance

Quercus agrifolia – Quercus chrysolepis – Quercus parvula (shrub) Provisional Association Quercus parvula (shrub) Provisional Association Quercus (parvula, wislizeni) – Arctostaphylos glandulosa Association

**9c.** Arctostaphylos glandulosa dominates or co-dominates with Adenostoma fasciculatum and/or Quercus wislizeni on convexities, outcrops, ridges, or slopes. Sometimes *Q. wislizeni* may be a tree, though often it is shrubby in stands sampled. Soils may be derived from sandstone, serpentine, or gabbro. Species commonly found as emergent trees or sub-dominant shrubs include Arbutus menziesii, Arctostaphylos spp., Diplacus aurantiacus, and Heteromeles arbutifolia.

#### Arctostaphylos glandulosa Alliance<sup>1</sup>

<sup>&</sup>lt;sup>1</sup> The *Arctostaphylos glandulosa* Alliance is placed in the Pre-Montane Chaparral Group of the USNVC. For this project, it is also related to the Xeric Chaparral Group because some stands occupy exposed

Arctostaphylos glandulosa Association Arctostaphylos glandulosa – Adenostoma fasciculatum Association Arctostaphylos glandulosa – Adenostoma fasciculatum – Quercus wislizeni Association

**10.** Sclerophyll (i.e., thick-leaved) shrublands dominated by one or more of the following taxa: *Adenostoma, Arctostaphylos canescens, A. glandulosa, A. manzanita,* or *Ceanothus cuneatus*. Most stands occur on well-drained soils along exposures that are in full sun much of the growing season, including upper slopes, spur ridges, and convexities.

#### **Californian Xeric Chaparral Group**

**10a.** *Arctostaphylos canescens* and/or *A. manzanita* dominate or co-dominate, sometimes with co-dominant *Adenostoma fasciculatum*. Found typically on volcanic, Franciscan, and greenstone substrates. One alliance is recognized for all three *Arctostaphylos* vegetation types, with associations specific to each species.

#### Arctostaphylos (canescens, manzanita, stanfordiana) Alliance

Arctostaphylos canescens Provisional Association Arctostaphylos canescens – Arctostaphylos glandulosa – Adenostoma fasciculatum Provisional Association

Arctostaphylos manzanita Association

**10b.** *Ceanothus cuneatus* dominates or co-dominates with *Adenostoma fasciculatum*, often on convexities with westerly exposures. A variety of shrubs may intermix, including *Arctostaphylos*, *Baccharis*, *Eriodictyon*, *Heteromeles*, *Quercus durata*, and others.

#### Ceanothus cuneatus Alliance

*Ceanothus cuneatus* Association *Ceanothus cuneatus – Adenostoma fasciculatum* Association

**10c.** Adenostoma fasciculatum dominates, often with sub-dominant shrubs such as Arctostaphylos manzanita, A. glandulosa, or Diplacus aurantiacus. If A. fasciculatum co-dominates with Arctostaphylos spp., Ceanothus cuneatus, Cercocarpus montanus, Quercus berberidifolia, or Q. durata, key to one of the latter alliances instead of A. fasciculatum.

#### Adenostoma fasciculatum Alliance

Adenostoma fasciculatum Association Adenostoma fasciculatum – (Arctostaphylos glandulosa – Ceanothus jepsonii) Association Adenostoma fasciculatum – Diplacus aurantiacus Association

#### **Class C. Herbaceous Vegetation**

# Section I. Vegetation of: a) freshwater wetland or riparian settings with water or wet ground present temporarily, seasonally, or throughout the growing season,

southerly-facing sites with shallow soils, yet the alliance is typically found in areas with higher moisture from fog and rain as compared to *Adenostoma fasciculatum* and related xeric chaparral alliances with shallow soils.

b) saline or alkaline lowlands where water accumulates in the winter, or c) tidal salt or brackish marshes with seasonal or ephemeral inundations. Includes herbaceous vegetation dominated, co-dominated, or characterized by: Argentina (=Potentilla), Azolla, Bidens, Bolboschoenus, Carex, Ceratophyllum, Distichlis, Eleocharis macrostachya, Grindelia stricta, Hydrocotyle, Juncus arcticus, J. effusus, J. lescurii, J. patens, Lasthenia glaberrima, Lemna, Lepidium latifolium, Leymus triticoides, Ludwigia, Mimulus guttatus, Nuphar, Oenanthe, Persicaria, Pleuropogon, Sarcocornia (=Salicornia), Schoenoplectus, Scirpus, Sparganium, Spartina, Typha, and/or Xanthium.

**1.** Freshwater stands dominated by aquatic, floating or submerged plants, including *Azolla, Ceratophyllum, Hydrocotyle, Lemna, Ludwigia, Nuphar* and/or *Sparganium*. Found along slow-moving streams, still ponds, lakes, or on ground surfaces after water levels have dropped.

#### Western North American Freshwater Aquatic Vegetation Macrogroup

**1a.** *Ludwigia hexapetala* or *L. peploides* dominates, creating mats in shallow water or over wet soil. Other aquatic plants such as *Azolla*, *Lemna*, *Myriophyllum aquaticum*, *Polygonum*, and *Sparganium* may be present.

#### North American Temperate Ruderal Aquatic Vegetation Group

#### Eichhornia crassipes – Ludwigia (hexapetala, peploides) Provisional Semi-Natural Alliance

Ludwigia (hexapetala, peploides) Provisional Semi-Natural Association

**1b.** *Azolla filiculoides* or *Azolla mexicana* (=*A. microphylla*) dominates or characterizes stands on water or wet ground surfaces. If *Lemna* is co-dominant, key to this alliance.

#### Western North American Temperate Freshwater Aquatic Vegetation Group Azolla (filiculoides, microphylla) Alliance Azolla (filiculoides, microphylla) Association

**1c.**, *Ceratophyllum*, *Hydrocotyle*, *Lemna*, *Nuphar* or *Sparganium* dominates on or in water surfaces of streams, ponds or lakes.

#### Western North American Temperate Freshwater Aquatic Vegetation Group

**1c1.** *Ceratophyllum demersum* dominates. One stand was surveyed in Marin County along the southern shore of upper Abbott's Lagoon. Other stands are likely to occur in the county.

#### Ceratophyllum demersum Aquatic Provisional Alliance

Ceratophyllum demersum Western Provisional Association

**1c2.** *Nuphar lutea* dominates on the water surface. Algae and a variety of hydrophytes may intermix, including *Alisma, Carex, Hippuris vulgaris, Lemna, Polygonum*, and *Oenanthe*.

#### Nuphar lutea Alliance

Nuphar lutea ssp. polysepala Provisional Association

**1c3.** *Hydrocotyle ranunculoides* dominant on the water surface of coastal lagoons, ponds, freshwater lakes, and wet marshes growing with *Lemna* spp. and *Scirpus microcarpus*.

#### Hydrocotyle (ranunculoides, umbellata) Alliance

Hydrocotyle ranunculoides Association

**1c4.** *Sparganium eurycarpum* is dominant in wetlands with other forbs including *Agrostis pallens, Oenanthe sarmentosa,* and *Rumex conglomeratus*.

#### Sparganium (angustifolium) Alliance

Sparganium eurycarpum Provisional Association

**2.** Salt and brackish marshes dominated or co-dominated by *Atriplex prostrata*, *Bolboschoenus*, *Cotula coronopifolia*, *Distichlis spicata*, *Frankenia salina*, *Grindelia stricta*, *Jaumea carnosa*, *Lilaeopsis occidentalis*, *Sarcocornia* (=*Salicornia*), *Spartina*, *Triglochin* spp., or other plants. May appear as sparsely vegetated mudflats at low tide, or during restoration (as along San Pablo Bay). Additionally, Intertidal Temperate Pacific Seagrass Beds with *Zostera* spp. and Mudflats with trace amounts of cover by herbs are included here (see 2c to 2d).

**2a.** Bolboschoenus maritimus, Distichlis spicata, Frankenia salina, Grindelia stricta, Jaumea carnosa, Sarcocornia (=Salicornia), Spartina and/or Triglochin spp. dominant or co-dominant tidal salt to brackish marshes.

#### North American Pacific Coastal Salt Marsh Macrogroup

#### **Temperate Pacific Salt Marsh Group**

**2a1.** Bolboschoenus maritimus or *B. robustus* dominates or co-dominates with *Sarcocornia* (=*Salicornia*) *pacifica*.

#### **Bolboschoenus maritimus Alliance**

Bolboschoenus maritimus Association\* Bolboschoenus maritimus – Sarcocornia pacifica Association

**2a2.** *Distichlis spicata* dominates or co-dominates with *Frankenia salina* and/or *Jaumea carnosa*. Non-native grasses including *Avena* spp. and *Bromus hordeaceus* may have high cover and *Sarcocornia pacifica* may be present as a sub-dominant.

#### Distichlis spicata Alliance

Distichlis spicata – Annual Grasses Association Distichlis spicata – Frankenia salina – Jaumea carnosa Association Distichlis spicata – (Sarcocornia pacifica) Association

**2a3.** *Frankenia salina* is strongly dominant in tidal marsh settings with other salt tolerant plants such as *Limonium californicum* and *L. ramosissimum. Sarcocornia pacifica* or *Distichlis spicata* may be present as a sub-dominant.

#### Sarcocornia pacifica (Salicornia depressa) Alliance

Frankenia salina – Limonium californicum – Monanthochloe littoralis – Sarcocornia pacifica Association\*

**2a4.** Sarcocornia pacifica dominates or co-dominates with Distichlis spicata, *Frankenia salina, Jaumea carnosa, Triglochin* spp. including *Triglochin concinna,* and/or *Lepidium latifolium*. Stands found in coastal salt marshes, alkali flats, and wetland mudflats. Sometimes, *Jaumea carnosa* is dominant with *S. pacifica* subdominant and keyed here.

#### Sarcocornia pacifica (Salicornia depressa) Alliance

Sarcocornia pacifica – Cotula coronopifolia Association Sarcocornia pacifica – Jaumea carnosa – Distichlis spicata Association Sarcocornia pacifica Tidal Association

**2a5.** *Triglochin maritima* dominates or co-dominates with *Distichlis spicata, Sarcocornia pacifica, Jaumea carnosa,* or *Frankenia salina* in marshes of Tomales Bay.

#### Sarcocornia pacifica (Salicornia depressa) Alliance

Triglochin maritima Association

**2a6.** Festuca rubra dominates in tidal marsh and dune overwash settings. **Deschampsia cespitosa – Festuca rubra Brackish Salt Marsh Alliance** Festuca rubra – (Argentina egedii) Provisional Association

**2a7.** *Spartina foliosa* dominates on mudflats, banks, berms, and margins of bays and deltas.

#### Spartina foliosa Alliance

Spartina foliosa Association

**2a8.** *Grindelia stricta* dominates or co-dominates with natives such as *Sarcocornia pacifica, Distichlis spicata,* and/or *Frankenia salina* or with non-native herbs such as *Polypogon monspeliensis, Rumex crispus,* and *Bromus diandrus.* Stands may be found on salt or alkaline marshes, tidal flats, or levees.

Grindelia (stricta) Provisional Alliance

Grindelia stricta Provisional Association

**2b.** Non-native species such as *Cotula coronopifolia, Polypogon monspeliensis,* and/or *Atriplex prostrata* dominate in low-lying sloughs and other disturbed alkaline or saline wetlands.

#### Western North American Ruderal Marsh, Wet Meadow & Shrubland Macrogroup

#### Western North American Ruderal Marsh, Wet Meadow & Shrubland Group

Atriplex prostrata – Cotula coronopifolia Semi-Natural Alliance Cotula coronopifolia Semi-Natural Association

**2c.** *Zostera marina* and/or *Z. pacifica* dominate in sub-tidal and aquatic marine settings.

#### **Temperate Seagrass Aquatic Vegetation Macrogroup**

#### **Temperate Pacific Seagrass Bed Group**

#### Zostera (marina, pacifica) Pacific Aquatic Alliance\*

Zostera marina Association

**2d.** Tidal mudflats or dry pond bottoms (sometimes in sites undergoing restoration) typically with trace amounts of cover by herbs.

#### Vancouverian Lowland Marsh, Wet Meadow & Shrubland Macrogroup

#### **Temperate Pacific Freshwater Wet Mudflat Group**

**2d1.** *Lilaeopsis occidentalis* dominates in coastal salt marsh settings. Stands are not likely in Marin Co. but may be in surrounding counties.

#### Lilaeopsis occidentalis Provisional Alliance\*

**2d2.** Mudflats or dry pond bottoms (sometimes in sites undergoing restoration) with trace amounts of cover by *Agrostis avenacea, Sarcocornia pacifica, Sesuvium,* and others. Cover by plants is sparse and/or uneven.

#### Mudflat/Dry Pond Bottom Mapping Unit

**3.** Freshwater or brackish stands dominated by *Argentina*, *Carex pansa*, *C. obnupta*, *C. praegracilis*, *Juncus effusus*, *J. lescurii*, *J. patens*, *Oenanthe*, *Schoenoplectus*, *Scirpus microcarpus*, and/or *Typha*, where water is present throughout all or most of the growing season. Soils have high organic content and may be poorly aerated.

#### Arid West Interior Freshwater Marsh Macrogroup

**3a.** *Schoenoplectus* and/or *Typha* dominate in the herbaceous layer. Stands are found along streams, ditches, shores, bars, and channels of river mouth estuaries; around ponds and lakes; and in sloughs, swamps, and freshwater to brackish marshes.

#### Arid West Freshwater Marsh Group

**3a1.** Schoenoplectus acutus or Schoenoplectus californicus dominates or codominates with other herbs including *Typha* spp. Occurs in both freshwater and tidal marshes, along ponds and lagoons.

#### Schoenoplectus (acutus, californicus) Alliance Schoenoplectus acutus Association Schoenoplectus californicus Association

**3a2.** *Typha latifolia, T. angustifolia,* and/or *T. domingensis* dominate in semipermanently flooded freshwater or brackish marshes. If *Schoenoplectus acutus* or *S. californicus* is co-dominant, key to the appropriate *Schoenoplectus* Alliance.

#### Typha (angustifolia, domingensis, latifolia) Alliance

*Typha (latifolia, angustifolia)* Association *Typha domingensis* Association

**3b.** Argentina egedii, Bolboschoenus maritimus, B. robustus, Carex nudata, C. obnupta, C. praegracilis, C. pansa, C. subbracteata, C. tumulicola, Distichlis spicata, Eleocharis macrostachya, Festuca rubra, Juncus covillei, J. effusus, J. hesperius, J. lescurii, J. patens, J. occidentalis, J. phaeocephalus, Oenanthe, and/or Scirpus microcarpus dominate or co-dominate in mesic or wetland settings. Holcus, Hypochaeris, Leontodon, Rumex and Vulpia bromoides may intermix with similar cover. Stands may be found along seasonally flooded brackish marshes, coastal sand dunes, swales and plains, shallowly inundated woods, meadows, roadside ditches, mudflats, coastal swamps, lakeshores, marshes, and riverbanks.

#### Vancouverian Freshwater Wet Meadow & Marsh Group

**3b1.** *Carex praegracilis, C. pansa, C. subbracteata,* or *C. tumulicola* dominates or co-dominates with *Holcus lanatus* or *Lolium perenne*. Stands of *C. praegracilis* are not restricted to the coast and may be found interior in the county in moist meadows and hillside depressions.

#### Juncus (effusus, patens) – Carex (pansa, praegracilis) Alliance Carex pansa Provisional Association Carex praegracilis Coastal Provisional Association Carex tumulicola Provisional Association

**3b2.** Carex obnupta and/or Scirpus microcarpus dominates or co-dominates with other shrubs and herbs including Argentina egedii, Baccharis pilularis, Juncus effusus, J. patens, Oenanthe sarmentosa, and Rubus ursinus across a variety of freshwater and brackish settings near the coast.

#### Carex obnupta – Oenanthe sarmentosa – Scirpus microcarpus Alliance Carex obnupta Association Carex obnupta – Juncus patens Association Scirpus microcarpus Pacific Coast Association

**3b3.** *Juncus effusus*, *J. patens*, *J. covillei*, *J. hesperius*, *J. occidentalis*, and/or *J. phaeocephalus* dominate individually or in combination near the coast or farther inland. Co-dominant species may include *Carex densa*, *Holcus lanatus*, *Hypochaeris radicata*, *Juncus bufonius*, and *Vulpia bromoides*.

#### Juncus (effusus, patens) – Carex (pansa, praegracilis) Alliance Juncus covillei Provisional Association

Juncus coviller Provisional Association Juncus effusus Association Juncus patens Association Juncus patens – Holcus Ianatus Provisional Association Juncus patens – Juncus occidentalis Provisional Association Juncus phaeocephalus Association

**3b4.** *Juncus lescurii* dominates or co-dominates with *Argentina egedii*, *Carex obnupta*, or *Distichlis spicata* in slightly brackish marshes or freshwater marshes and meadows.

#### Carex obnupta – Oenanthe sarmentosa – Scirpus microcarpus Alliance Juncus lescurii Association

**3b5.** Argentina egedii (=A. anserina or Potentilla anserina ssp. pacifica) and/or Festuca rubra dominates or co-dominates with Calamagrostis nutkaensis, Carex obnupta, Holcus lanatus, Juncus spp., Leontodon taraxacoides, Lotus corniculatus, Schoenoplectus californicus, and Trifolium wormskioldii in freshwater to brackish marsh habitats.

#### Carex obnupta – Oenanthe sarmentosa – Scirpus microcarpus Alliance Argentina egedii – (Juncus lescurii) Association Carex obnupta – Argentina egedii Provisional Association

**3b6.** *Oenanthe sarmentosa* dominates or co-dominates with *Argentina egedii* or other herbs in freshwater to slightly brackish marshes.

#### Carex obnupta – Oenanthe sarmentosa – Scirpus microcarpus Alliance Oenanthe sarmentosa Association

**4.** Wetland herbaceous vegetation dominated or characterized by *Alisma* spp., *Bidens frondosa*, *Bolboschoenus glaucus*, *Carex barbarae*, *C. densa*, *C. nudata*, *C. serratodens*, *Juncus arcticus*, *Grindelia* spp., *Lepidium latifolium*, *Leymus triticoides*, *Mimulus guttatus*, *Persicaria (=Polygonum) lapathifolia*, or *Xanthium strumarium*. Stands occupy settings where saturated soil or standing water throughout the growing season are key characteristics.

**4a.** Stands dominated or characterized by the species of *Carex*, *Juncus*, *Leymus*, or *Mimulus* mentioned above.

#### Vancouverian Lowland Marsh, Wet Meadow & Shrubland Macrogroup

#### Vancouverian Freshwater Wet Meadow & Marsh Group

**4a1.** *Carex barbarae* dominates in seasonally or intermittently saturated wetlands.

#### Carex barbarae Alliance

Carex barbarae Association

**4a2.** *Carex serratodens* dominates or co-dominates with *Agoseris heterophylla*, *Juncus arcticus*, *J. occidentalis* or *Leymus triticoides*. Stands are often found on serpentine seeps and meadows.

#### Juncus (effusus, patens) – Carex (pansa, praegracilis) Alliance Carex serratodens Provisional Association

**4a3.** *Carex densa* dominates individually or in combination near the coast or farther inland in wet meadows. Co-dominant species may include *Holcus lanatus*, *Juncus* spp., *Mentha pulegium*, *Plantago lanceolatum*, and *Ranunculus californicus*.

Juncus (effusus, patens) – Carex (pansa, praegracilis) Alliance Carex densa Provisional Association

**4a4.** *Carex amplifolia* dominates in wet meadow areas with *Carex gynodynama* and *Juncus* spp.

Juncus (effusus, patens) – Carex (pansa, praegracilis) Alliance Carex amplifolia – Carex gynodynama Provisional Association

**4a5.** *Carex nudata* dominates with other herbs lower in cover including *Equisetum* spp. along rocky streams and streambanks. Stands occur in Sonoma and San Mateo Co., and may occur in small stands in Marin Co.

#### Carex nudata Alliance\*

Carex nudata Association\*

**4a6.** *Juncus arcticus* (var. *balticus* or *mexicanus*) dominates in freshwater, brackish, or alkaline settings. *Argentina egedii, Carex* spp., *Mentha pulegium* and other hydrophytes may intermix as sub-dominants.

#### *Juncus arcticus* (var. *balticus, mexicanus*) Alliance\* *Juncus arcticus* var. balticus – (var. mexicanus) Association\*

**4a7.** *Leymus triticoides* dominates or co-dominates with *Lolium perenne* or other non-native grasses or forbs. Stands are found on poorly drained floodplains, valley bottoms, and brackish marsh margins.

#### Leymus cinereus – Leymus triticoides Alliance

Leymus triticoides Association

**4a8.** *Mimulus guttatus* or another wetland *Mimulus* species dominates or codominates in the herbaceous layer with *Cirsium* and *Juncus* spp. or non-native grasses such as *Lolium perenne* and *Polypogon monspeliensis*. Stands are found in moist or saturated settings along streams, ephemeral cascades, ditches, fens, seeps, and springs often with high cover of moss.

#### *Mimulus (guttatus)* Alliance *Mimulus guttatus* Association

**4b.** Stands dominated or characterized by non-native, ruderal, or disturbance adapted taxa: *Alisma* spp., *Bolboschoenus glaucus, Lepidium, Euthamia, Bidens, Persicaria*, and/or *Xanthium*.

**4b1.** *Lepidium latifolium* dominates in the herbaceous layer along intermittently and seasonally flooded freshwater and brackish marshes and riparian corridors. In alkaline or saline settings, *Distichlis spicata* is commonly present.

#### Western North American Ruderal Marsh, Wet Meadow & Shrubland Group

#### Lepidium latifolium – (Lactuca serriola) Semi-Natural Alliance Lepidium latifolium Semi-Natural Association

**4b2.** *Persicaria* (= *Polygonum*) spp., *Alisma* spp., and/or *Xanthium strumarium* co-dominate or dominate in marshes and regularly disturbed vernally wet ponds, fields, and stream terraces.

#### **Temperate Pacific Freshwater Wet Mudflat Group**

#### Polygonum lapathifolium – Xanthium strumarium Alliance

Alisma (triviale) Provisional Association Polygonum (amphibium, lapathifolium) Association Xanthium strumarium Association

**4b3.** *Euthamia occidentalis, Hoita orbicularis, Bidens* spp., and/or the native herb *Ludwigia palustris* dominates or co-dominates in wetlands with emergent shrubs such as *Rubus ursinus. Baccharis glutinosa* (= *B. douglasii*) is often present.

#### Temperate Pacific Freshwater Wet Mudflat Group

Bidens cernua – Euthamia occidentalis – Ludwigia palustris Provisional Alliance Bidens frondosa Provisional Association Euthamia occidentalis Provisional Association\*

**4b1.** Other non-native plants dominant in marsh settings, but without general repeated patterning in the data, yet may include *Bolboschoenus glaucus, Polypogon monspeliensis, Rumex crispus,* among others.

#### Western North American Ruderal Marsh, Wet Meadow & Shrubland Group

**5.** Herbaceous stands dominated or characterized by *Eleocharis macrostachya*, *E. acicularis, Eryngium aristulatum, Lasthenia glaberrima, L. fremontii, Limnanthes douglasii, Navarretia leucocephala, Pleuropogon californicus* or *Trifolium variegatum*. In the *Manual of California Vegetation* (Sawyer et al. 2009), these stands are recognized in a macrogroup associated with vernal pools, even though they do not always occur in vernal pool settings. Future versions of the hierarchy will likely split vernal pool and non–vernal pool stands into different alliances, groups, and macrogroups based on ecological and environmental differences. Few true vernal pool types occur in Marin County.

#### Western North American Vernal Pool Macrogroup

#### Californian Vernal Pool / Swale Bottomland Group

**5a.** *Eryngium aristulatum* or *Hemizonia congesta* is co-dominant in the herbaceous layer with other swale and vernal pool species.

#### Eryngium aristulatum Alliance

Hemizonia congesta Association\*

**5b.** *Pleuropogon californicus* and/or *Lasthenia glaberrima* are present, sometimes with high cover in the herbaceous layer along with *Limnanthes douglasii*, *Navarretia leucocephala*, *Eryngium aristulatum*, and/or *Isoetes howellii*. If *Eleocharis macrostachya* or *E. palustris* is present and co-dominant, key to this alliance instead of *Eleocharis*. Stands typically occur in vernal pools or vernally influenced marshes.

#### Lasthenia glaberrima Alliance

Lasthenia glaberrima – Pleuropogon californicus Association

**5c.** *Eleocharis macrostachya* dominates in the herbaceous layer along lakeshores, streambeds, swales, vernal pools, pastures, ditches, and ponds. *Juncus phaeocephalus* and *J. patens* may also be present. If *Lasthenia glaberrima* or *Pleuropogon californicus* have high cover, key to the *L. glaberrima* Alliance above.

#### Eleocharis (acicularis, macrostachya) Alliance

Eleocharis macrostachya Association

**5d.** *Malvella leprosa* characteristically present with *Eleocharis acicularis* and with salt tolerant species such as *Heliotropium curassavicum* and *Phyla nodiflora* in the herbaceous layer. One stand was sampled along the southeast bank of Stafford Lake in Marin County.

#### Eleocharis (acicularis, macrostachya) Alliance

**5e.** *Trifolium variegatum* dominates or co-dominates in the herbaceous layer with a variety of other native and non-native herbs such as *Bromus* spp., *Juncus bufonius, Lolium perenne, Lotus* spp., *Plagiobothrys* spp., *Trifolium fucatum,* and others. Stands occur in vernally wet, shallow swales.

#### Trifolium variegatum Alliance

Trifolium variegatum Association

**5f.** Other vernal pool, wet depression, and swale species are dominant or characteristically present including a variety of native and non-native herbs such

as *Bromus* spp., *Hordeum* spp., *Juncus* spp., *Limnanthes douglasii, Lolium perenne, Plagiobothrys* spp., *Trifolium* spp., and others. Stands occur in vernally wet swales and pools.

#### **Californian Vernal Pool / Swale Bottomland Group**

Section II. Vegetation dominated or characterized by herbaceous species that occupy dry, seasonally moist, and usually well-drained sites that range from interior dry ridges and cliffs to ocean bluffs, dunes, and terraces with cooling summer fog and salty breezes. Stands are not wet or inundated as in Section I above. This group includes native and non-native annual and perennial grasslands, seral herbaceous stands, dry cliff and canyon vegetation, and coastal dune/ bluff vegetation. Dominant, co-dominant, and characteristic taxa include: Abronia, Agrostis gigantea, A. stolonifera, Allium falcifolium, Ambrosia, Ammophila, Anthoxanthum, Avena, Brachypodium, Brassica, Briza, Bromus, Calamagrostis, Carpobrotus, Centaurea, Cynosurus, Danthonia, Deschampsia, Dudleya, Elymus elymoides, E. glaucus, E. multisetus, E. luteolum, E. nudum, Erodium, Eryngium armatum, Eschscholzia, Festuca arundinacea, F. californica, F. idahoensis, Heterotheca, Holcus lanatus, Hordeum, Lasthenia californica, Leymus mollis, Lolium, Melica, Mesembryanthemum, Nassella, Phalaris, Plagiobothrys nothofulvus, Plantago erecta, Pteridium, Raphanus, Sedum, Selaginella, Streptanthus, and/or Vulpia spp.

**6.** Allium falcifolium, E. luteolum, E. nudum, Polypodium californicum, Sedum spathulifolium, Selaginella wallacei, and/or Streptanthus glandulosus characterize or dominate stands on exposed rock or coastal headlands and cliffs; OR Lichen and/or moss is characteristic and dominant.

#### Western North American Cliff, Scree & Rock Vegetation Macrogroup

#### Californian Cliff, Scree & Rock Vegetation Group

**6a.** *Selaginella wallacei* or *S. bigelovii* dominates or characterizes small stands on rock outcrops, cliff faces, or skeletal soils over gently to steeply sloping, impervious substrates. Moss and lichen species often intermix.

#### Selaginella (bigelovii, wallacei) Alliance Selaginella wallacei / Lichen – Moss Provisional Association

**6b.** Sparsely vegetated herbaceous stands (generally less than 2% absolute cover) characterized by *Allium falcifolium*, *Claytonia exigua*, *Dudleya* spp., *Eriogonum luteolum*, *E. nudum*, *Plantago erecta*, *Streptanthus batrachopus*, and/or *S. glandulosus* growing on steep serpentine barrens with exposed gravel and bedrock.

Allium spp. – Streptanthus spp. – Hesperolinon spp. Serpentinite Alliance Allium falcifolium – Eriogonum luteolum – Streptanthus (batrachopus, morrisonii) Association Streptanthus glandulosus – Dudleya abramsii / Lichen – Moss Association **6c.** *Sedum spathulifolium* and/or *Polypodium* spp. dominate or co-dominate in small stands on steep north-facing rock outcrops and vertical cliff faces. Moss and lichen species often have high cover.

#### Sedum spathulifolium Provisional Alliance

Sedum spathulifolium – Polypodium californicum / Lichen – Moss Provisional Association

**6d.** The native *Dudleya farinosa* or other *Dudleya* spp. is characteristic, dominant or co-dominant with herbs such as *Eriogonum latifolium, Vulpia bromoides*, and others. OR Lichen and/or moss is characteristic and dominant. Often on rocky coastal bluffs, cliffs, headlands, and bedrock outcrops.

#### Dudleya cymosa – Dudleya lanceolata / Lichen – Moss Alliance Dudleya farinosa / Lichen – Moss Provisional Association

**7.** *Corethrogyne filaginifolia* or *Eriogonum nudum* dominates or co-dominates with nonnative herbs in upland stands including rocky sites and areas with recent disturbance.

#### **Californian Annual & Perennial Grassland Macrogroup**

#### **Californian Perennial Grassland Group**

**7a.** *Eriogonum nudum* or *Corethrogyne filaginifolia* co-dominates with *Bromus diandrus, Erodium botrys, Vulpia bromoides,* and others in herbaceous stands often occupying steep slopes and exposed rocky convexities. Stands occur in Sonoma and Contra Costa Co., and may occur as small stands in Marin Co.

#### Corethrogyne filaginifolia – Eriogonum (elongatum, nudum) Alliance\* Eriogonum nudum Association\*

**8.** Native and non-native annual forb/grass vegetation AND native perennial grasslands growing within the California Mediterranean climate. Stands are generally often found in relatively drier sites than those in the Western North American Ruderal Marsh, Wet Meadow & Shrubland and Western North American Ruderal Grassland & Shrubland Macrogroups, which is more common near the coast (see step 9). Includes vegetation characterized by, but not limited to *Amsinckia, Avena, Brassica, Bromus, Centaurea, Cynosurus, Elymus glaucus, Eschscholzia, Lasthenia californica, Lolium, Lupinus, Melica, Nassella, Pennisetum, Plagiobothrys nothofulvus, Plantago erecta, Pteridium aquilinum, and Vulpia microstachys.* 

#### Californian Annual & Perennial Grassland Macrogroup

**8a.** Herbaceous vegetation dominated, co-dominated or characterized by native annual forbs and grasses such as *Amsinckia, Eschscholzia, Lasthenia californica, Lupinus, Plagiobothrys, Plantago erecta,* and *Vulpia microstachys.* Commonly occurring taxa include *Avena, Bromus, Cryptantha, Geranium, Dichelostemma, Lolium,* and *Vulpia.* Stands are found on upland slopes, flats, and ridges.

#### Californian Annual Grassland & Forb Meadow Group

**8a1.** *Eschscholzia californica*, *Lupinus bicolor*, and/or *L. nanus* dominate or codominate with a variety of native and non-native forbs and grasses.

> *Eschscholzia (californica) – Lupinus (nanus)* Alliance Bromus hordeaceus – Lupinus nanus – Trifolium spp. Association

**8a2.** *Plagiobothrys nothofulvus* dominates and intermixes with a variety of native and non-native forbs and grasses.

#### Plagiobothrys nothofulvus Alliance\*

Plagiobothrys nothofulvus – Daucus pusillus – Trifolium microcephalum Provisional Association\*

**8a3.** Lasthenia californica, Calycadenia spp., Hemizonia congesta, Hesperevax sparsiflora, Lomatium, Lotus humistratus, Micropus californicus, Plantago erecta, and/or Vulpia microstachys dominate individually or in combination as characteristic plants in the herbaceous layer. Lasthenia californica, Plantago erecta, and/or Vulpia microstachys are often present, sometimes with sparse cover.

#### Lasthenia californica – Plantago erecta – Vulpia microstachys Alliance

Hemizonia congesta – Lolium perenne Association Lasthenia californica – Plantago erecta – Hesperevax sparsiflora Association Lotus humistratus – Plantago erecta – Lomatium spp. Provisional Association Micropus californicus Provisional Association\* Plantago erecta – Lolium perenne lichen-rocky Association Vulpia microstachys – Plantago erecta – Calycadenia (truncata, multiglandulosa) Association

**8a4.** *Amsinckia* spp. and/or *Phacelia* spp. dominate and characterize stands with a variety of native and non-native forbs and grasses.

#### Amsinckia (menziesii, tessellata) – Phacelia spp. Alliance Amsinckia spectabilis Provisional Association

**8b.** *Elymus elymoides, E. multisetus, Melica* spp., and/or *Nassella pulchra*, all native perennial grasses, are dominant or characteristic in stands, sometimes with equal or greater cover of non-native herbs.

#### **Californian Perennial Grassland Group**

**8b1**. *Elymus elymoides* or *E. multisetus* dominates or co-dominates in stands on serpentine soils, often on southerly exposures. Stands of *Elymus multisetus* with *Eschscholzia californica* and/or *Plantago erecta* were encountered most often in the sites visited for this project; *Dichelostemma capitatum*, *Eriogonum nudum*, *Lotus humistratus*, and *Minuartia douglasii* were also commonly present.

Nassella spp. – Melica spp. Alliance Elymus multisetus – (Eschscholzia californica – Plantago erecta) Association

**8b2.** *Melica californica, M. torreyana,* and/or *Nassella pulchra* are dominant, codominant or characteristic in stands. *Avena, Bromus, Hemizonia congesta, Lolium perenne, Plantago erecta, P. lanceolata.* and/or *Trifolium* spp. intermix as dominant, co-dominant or characteristic taxa in associations of this alliance. If *Danthonia californica* or *Festuca idahoensis* is co-dominant or characteristic with *Nassella pulchra,* then key to the *Festuca idahoensis – Danthonia* alliance.

Nassella spp. - Melica spp. Alliance

Melica californica Association Melica torreyana Association Nassella pulchra Association Nassella pulchra – Avena spp. – Bromus spp. Association Nassella pulchra – Hemizonia congesta Association Nassella pulchra – Lolium perenne – (Trifolium spp.) Association Nassella pulchra – Lolium perenne – Plantago erecta Serpentine Association

**8c.** Herbaceous vegetation strongly dominated (typically >85% relative cover) by non-native grasses and forbs such as *Aegilops, Avena, Brachypodium, Brassica, Briza, Bromus, Carduus pycnocephalus, Centaurea, Cynosurus, Danthonia pilosa (Rytidosperma penicillatum), Erodium, Lolium, Nassella manicata, Pennisetum, and <i>Raphanus*. Native herbaceous species have insignificant cover in these stands, especially during the active growing season. Stands are found in foothills, rangelands, fallow fields, woodland openings, riparian areas, and disturbed settings.

#### Californian Ruderal Grassland, Meadow & Scrub Group

**8c1.** *Avena*, *Brachypodium*, *Briza*, *Bromus*, *Erodium* and/or *Hypochaeris* dominate individually or in combination. If *Elymus caput-medusae* is co-dominant with *Avena* and/or *Bromus* spp., those stands can also key here. If *Lolium perenne* is co-dominant key to that alliance.

#### Avena spp. – Bromus spp. Semi-Natural Alliance

Avena barbata – Avena fatua Semi-Natural Association Brachypodium distachyon Semi-Natural Association Briza maxima Provisional Semi-Natural Association Bromus diandrus. Semi-Natural Association Bromus hordeaceus – Erodium botrys Semi-Natural Association Hypochaeris glabra – Vulpia bromoides Semi-Natural Association

**8c2.** Brassica nigra, Raphanus sativus, Carduus pycnocephalus, Carthamus lanatus, Centaurea solstitialis, Silybum marianum, or another non-native forb dominates in the herbaceous layer, often in old or active agriculture lands, disturbed fields, and upland grazed areas.

#### Brassica nigra – Centaurea (solstitialis, melitensis) Semi-Natural Alliance Brassica nigra Semi-Natural Association Carduus pycnocephalus – Silybum marianum Provisional Semi-Natural Association Carthamus lanatus Provisional Semi-Natural Association\* Centaurea solstitialis Semi-Natural Association\* Raphanus sativus Semi-Natural Association

**8c3.** *Cynosurus echinatus, Danthonia pilosa (Rytidosperma penicillatum),* and/or *Nassella manicata* dominate or co-dominate in the herbaceous layer. *Anagallis, Avena, Lolium, Plantago lanceolata, Rumex,* and *Vulpia bromoides* are often present.

Cynosurus echinatus – Arrhenatherum elatius Semi-Natural Alliance Cynosurus echinatus – (Danthonia pilosa – Nassella manicata) Provisional Semi-Natural Association **8c4.** *Lolium perenne* dominates or co-dominates with *Avena* spp., *Bromus* spp., *Hordeum marinum*, *H. murinum*, *Medicago*, *Trifolium subterraneum*, *Elymus caput-medusae*, and other non-natives in the herbaceous layer. Native species are typically less than 10% relative cover. These invaded stands are often found on moist or poorly drained sites, on or off serpentine.

#### Lolium perenne Semi-Natural Alliance

Lolium perenne Semi-Natural Association Lolium perenne – Hordeum marinum – Ranunculus californicus Semi-Natural Association Lolium perenne – Lotus corniculatus Semi-Natural Association

**8c5.** *Aegilops triuncialis* dominates or co-dominates with *Avena barbata*, *Bromus hordeaceus*, *Lolium perenne*, and other non-natives in herbaceous stands. Often found on dry grasslands with serpentinite parent material.

#### Lolium perenne Semi-Natural Alliance

Aegilops triuncialis - Hemizonia congesta Provisional Semi-Natural Association\*

**9.** Herbaceous vegetation dominated, co-dominated, or characterized by native or nonnative perennial grasses and forbs. Stands are generally found in moister settings than those in the Californian Annual & Perennial Grassland Macrogroup (see step 8) and are often coastal. The grasses include: *Agrostis gigantea*, *A. stolonifera*, *Anthoxanthum*, *Calamagrostis nutkaensis*, *Cortaderia* spp., *Bromus carinatus*, *Danthonia californica*, *Deschampsia cespitosa*, *Elymus elymoides*, *E. multisetus*, *Festuca arundinacea*, *F. californica*, *F. idahoensis*, *Holcus lanatus*, *Hordeum brachyantherum*, *Iris douglasiana*, and/or *Phalaris aquatica*. Forbs include: *Conium maculatum*, *Dipsacus* spp., *Heterotheca sessiliflora*, *Pteridium aquilinum* and *Thermopsis californica*. Note: stands dominated by *Lolium perenne* key out in step 8 above.

**9a.** *Agrostis, Anthoxanthum, Cortaderia* spp., *Festuca arundinacea, Holcus,* and/or *Phalaris* are dominant, co-dominant, or characteristic in herbaceous stands.

# Western North American Ruderal Marsh, Wet Meadow & Shrubland Macrogroup

#### Western North American Ruderal Marsh, Wet Meadow & Shrubland Group

**9a1.** Non-native, mesic to wet, disturbed pasturelands dominated or co-dominated by the following perennial grasses: *Agrostis gigantea*, *A. stolonifera*, *Festuca arundinacea*, and/or *Phalaris*. If native species are present and co-dominant, key to an alliance dominated or characterized by natives. Found in wet settings, including brackish marshes, meadows, stream terraces, wet pastures, agricultural wetlands, or tidal zones.

**9a1a.** Agrostis gigantea, A. stolonifera, and/or Festuca arundinacea dominate or co-dominate in the herbaceous layer. The stands encountered for this project were dominated by *F. arundinacea*, though stands dominated by *Agrostis* may be present in Marin County.

#### Poa pratensis – Agrostis gigantea – Agrostis stolonifera Semi-Natural Alliance

Festuca arundinacea Provisional Semi-Natural Association

**9a1c.** *Phalaris aquatica* dominates in naturalized or planted stands. Other nonnative herbs, such as *Avena barbata* and *Hypochaeris glabra* may be present with low cover.

#### Phalaris aquatica – Phalaris arundinacea Semi-Natural Alliance Phalaris aquatica Provisional Semi-Natural Association Phalaris aquatica – Avena barbata Provisional Semi-Natural Association

**9a2.** Non-native, slightly mesic, disturbed herblands dominated or co-dominated by the following perennial grasses and forbs: *Anthoxanthum, Cortaderia, Cynosurus, Nassella manicata,* and/or *Holcus,* and/or the following forbs: *Ageratina adenophora, Conium maculatum, Dipsacus fullonum, Dipsacus sativus, Echium candicans,* or *Foeniculum vulgare.* If native species are present and co-dominant, key to an alliance dominated or characterized by natives. Found in meadows, moist pastures, agricultural areas, coastal terraces, or coastal bluffs.

#### Western North American Ruderal Grassland & Shrubland Macrogroup

#### Southern Vancouverian Lowland Ruderal Grassland & Shrubland Group

**9a2a.** *Holcus lanatus* and/or *Anthoxanthum odoratum* dominate individually or in combination. Other co-dominants may include *Briza maxima*, *Lolium perenne*, *Plantago lanceolata*, *Rumex acetosella*, and *Vulpia bromoides*.

#### Holcus Ianatus – Anthoxanthum odoratum Semi-Natural Alliance Holcus Ianatus Semi-Natural Association Holcus Ianatus – Anthoxanthum odoratum Semi-Natural Association

**9a2b.** Conium maculatum, Ageratina adenophora, Dipsacus fullonum, D. sativus, or Foeniculum vulgare dominates herbaceous stands, though various other taxa are likely present.

Conium maculatum – Foeniculum vulgare Semi-Natural Alliance Conium maculatum Semi-Natural Association Foeniculum vulgare Semi-Natural Association\* Dipsacus (fullonum, sativus) Provisional Semi-Natural Association

**9a2c.** *Cortaderia jubata* or *Cortaderia selloana* dominates in naturalized stands, sometimes in dense clumps, or other non-native plants such as *Echium candicans* dominant or co-dominant with *Cortaderia jubata*.

Cortaderia (jubata, selloana) Semi-Natural Alliance Cortaderia (jubata, selloana) Provisional Semi-Natural Association Echium candicans Semi-Natural Association\*

**9a2d.** *Cynosurus echinatus, Danthonia pilosa (Rytidosperma penicillatum),* and/or *Nassella manicata* dominate or co-dominate in the herbaceous layer. *Anagallis, Avena, Lolium, Plantago lanceolata, Rumex, and Vulpia bromoides* are often present.

Cynosurus echinatus – Arrhenatherum elatius Semi-Natural Alliance Cynosurus echinatus – (Danthonia pilosa – Nassella manicata) Provisional Semi-Natural Association

**9b.** Native, mesic to moist, primarily coastal grasslands dominated, co-dominated, or characterized by *Bromus carinatus*, *B. maritimus, Calamagrostis nutkaensis*,

Deschampsia cespitosa, Danthonia californica, Elymus glaucus, Eryngium armatum, Festuca californica, F. idahoensis, Heterotheca sessiliflora, Hordeum brachyantherum, Iris douglasiana, Pteridium aquilinum and/or Thermopsis californica. Other species such as Baccharis pilularis, Briza maxima, Holcus lanatus, Nassella pulchra, and/or Vulpia bromoides commonly intermix in stands. Found in a variety of settings, including dunes, bluffs, meadows, valley bottoms, alluvial slopes, terraces, meadows, and seasonally flooded areas with moderate salinity.

**9b1.** Deschampsia cespitosa, Danthonia californica, Iris douglasiana, and/or *Eryngium armatum* dominate or co-dominate individually or in combination (if *Holcus lanatus* has the highest cover, but these three species have at least 10% combined cover, key to *Deschampsia*). Settings range from coastal dunes and bluffs to inland plains (e.g., Santa Rosa Plain) to foothill meadows.

#### Vancouverian Lowland Marsh, Wet Meadow & Shrubland Macrogroup

#### Vancouverian Freshwater Wet Meadow & Marsh Group

#### Deschampsia cespitosa – Hordeum brachyantherum – Danthonia californica Alliance

Deschampsia cespitosa – Danthonia californica Association Deschampsia cespitosa – Eryngium armatum Association Deschampsia cespitosa – Horkelia marinensis Association Deschampsia cespitosa – Iris douglasiana Association Deschampsia (cespitosa, holciformis) Association

**9b2.** *Hordeum brachyantherum* dominates or co-dominates with *Achillea millefolium, Holcus lanatus, Hordeum marinum, Lolium perenne,* and/or *Lotus corniculatus* in moist meadows, along stream terraces and coastal bluffs, and near seeps and springs.

#### Vancouverian Lowland Marsh, Wet Meadow & Shrubland Macrogroup

#### Vancouverian Freshwater Wet Meadow & Marsh Group

#### Deschampsia cespitosa – Hordeum brachyantherum – Danthonia californica Alliance

Hordeum brachyantherum Lowland Association

**9b3.** *Calamagrostis nutkaensis* dominates or co-dominates with *Baccharis pilularis*. Other species such as *Carex obnupta, Heracleum maximum, Holcus lanatus, Juncus* spp., *Pteridium aquilinum,* and/or *Rubus ursinus* often intermix in stands.

#### Southern Vancouverian Lowland Grassland & Shrubland Macrogroup

#### Southern Vancouverian Shrub & Herbaceous Bald, Bluff & Prairie Group

#### Calamagrostis nutkaensis Alliance

Calamagrostis nutkaensis Association Calamagrostis nutkaensis – Carex (obnupta) – Juncus (patens) Association Calamagrostis nutkaensis / Baccharis pilularis Association

**9b4.** *Festuca idahoensis, Festuca rubra, Heterotheca sessiliflora,* and/or *Danthonia californica* dominate or characterize stands. Occasionally, the larger *Festuca californica* may replace *F. idahoensis* in somewhat shadier or less exposed sites. *Bromus carinatus, Elymus glaucus, Nassella pulchra, Plantago erecta,* and a variety

of native and non-native forbs and grasses may intermix as sub-dominants. *Festuca*, *Danthonia* or *Perideridia kelloggii* and other native species share at least 10% relative cover in the herb layer, with other non-native grasses and forbs sometimes having higher cover (e.g., *Cynosurus echinatus*, *Hypochaeris radicata*, and *Vulpia bromoides*).

#### Festuca idahoensis – Danthonia californica Alliance

Danthonia californica – Nassella pulchra Association Danthonia californica Coastal Association Festuca californica Association Festuca idahoensis – (Danthonia californica – Koeleria macrantha) Association Festuca idahoensis – Nassella pulchra Provisional Association Festuca idahoensis Ultramafic Provisional Association Festuca rubra Association Heterotheca sessiliflora – Danthonia californica Provisional Association Perideridia kelloggii – Danthonia californica Provisional Association

**9b5**. Bromus carinatus, Bromus maritimus, Elymus glaucus, Pteridium aquilinum, and/or Thermopsis californica dominate or co-dominate near meadows, in forested openings, and on elevated flats. Achillea millefolium, Bromus hordeaceus, Geranium dissectum, Rumex acetosella, and Vulpia bromoides are often present.

#### Bromus carinatus – Elymus glaucus Alliance

Bromus carinatus Association Elymus glaucus Association Pteridium aquilinum – Grass Association Thermopsis californica – Bromus carinatus – Annual Brome Association

**10.** Coastal dune, bluff, meadow, cliffs, and other vegetation dominated by herbaceous species such as *Abronia*, *Ambrosia*, *Ammophila*, *Artemisia pycnocephala*, *Carpobrotus*, *Dudleya*, *Erigeron glaucus*, *Eriogonum latifolium*, *Eriophyllum staechadifolium*, *Fragaria chiloensis*, *Leymus mollis*, and *Mesembryanthemum*; or Lichen and/or moss is dominant.

**10a.** Native species, including *Abronia latifolia*, *Ambrosia chamissonis*, *Artemisia pycnocephala*, *Lathyrus littoralis*, *Leymus mollis* and/or other herbs, are characteristic to dominant on dunes or bluffs. Plants are adapted to salt spray, wind and shifting sands and are thus capable of colonizing relatively unstable and sterile substrates.

#### Pacific Coastal Beach & Dune Macrogroup

**10a1.** *Leymus mollis* dominates or is characteristically present in the herbaceous layer. *Abronia, Ambrosia chamissonis, Artemisia pycnocephala, Cakile,* and other herbaceous species may be present as sub-dominants.

#### North Pacific Maritime Dune & Coastal Beach Group

#### Leymus mollis Alliance

Leymus mollis - Abronia latifolia - (Cakile spp.) Association

**10a2.** Abronia latifolia, Ambrosia chamissonis, Calystegia soldanella, Lathyrus littoralis, and/or Poa douglasii, are characteristically present to dominant, with Armeria maritima, Camissonia cheiranthifolia, Cardionema ramosissimum, Lupinus tidestromii, or Polygonum paronychia sometimes to often occurring as

associated species. Non-native species such as *Cakile maritima*, *Carpobrotus* spp., and *Ammophila arenaria* may also be present.

#### Californian Coastal Beach & Dune Group

#### Abronia latifolia – Ambrosia chamissonis Alliance

*Ambrosia chamissonis* Association *Abronia latifolia – Calystegia soldanella – Lathyrus littoralis* Association

**10a3.** Artemisia pycnocephala, Erigeron glaucus, Eriophyllum staechadifolium, Eriogonum latifolium, and/or Fragaria chiloensis dominate or characterize sea bluffs, stabilized dunes, and exposed coastal terraces. Shrubs such as Baccharis pilularis, Lupinus arboreus, L. versicolor, and Rubus ursinus may be present at low cover. Other native forbs and grasses may be present including Achillea millefolium, Angelica hendersonii, Bromus carinatus, Daucus pusillus and/or Dudleya spp.

#### Californian Coastal Beach & Dune Group

Eriophyllum staechadifolium – Erigeron glaucus – Eriogonum latifolium Alliance

Artemisia pycnocephala Association Erigeron glaucus – Fragaria chiloensis Association Eriophyllum staechadifolium – Eriogonum latifolium Association

**10a4.** *Ericameria ericoides, Lupinus chamissonis,* and/or other coastal bluff scrub are dominant or subdominant in the shrub layer, while psammophytic annuals such as noted in 10a.1 above are also often present.

Lupinus chamissonis – Ericameria ericoides Alliance Lupinus chamissonis – Ericameria ericoides Association

**10b.** Native *Dudleya farinosa* or other *Dudleya* spp. characteristic, dominant or codominant with herbs such as *Eriogonum latifolium, Vulpia bromoides*, and others; OR Lichen is characteristic and often dominant.

#### Western North American Cliff, Scree & Rock Vegetation Macrogroup

#### Californian Cliff, Scree & Rock Vegetation Group

Dudleya cymosa – Dudleya lanceolata / Lichen – Moss Alliance Dudleya farinosa / Lichen – Moss Provisional Association

**10c.** Non-natives, including *Ammophila*, *Cakile, Carpobrotus*, and/or *Mesembryanthemum* strongly dominate typically at >80% relative cover on dunes, bluffs, or disturbed lands. Emergent shrubs such as *Baccharis pilularis* or *Lupinus arboreus* may be present.

#### North Pacific Coastal Ruderal Grassland & Shrubland Macrogroup

#### North Pacific Maritime Coastal Ruderal Dune Group

**10c1.** Ammophila arenaria is strongly dominant in the herbaceous layer.

#### Ammophila arenaria Semi-Natural Alliance

Ammophila arenaria Semi-Natural Association Baccharis pilularis / Ammophila arenaria Association **10c2.** *Carpobrotus* and/or *Mesembryanthemum* dominate on bluffs, dunes, or disturbed lands, often forming impenetrable mats that limit natives from establishing.

#### Mesembryanthemum spp. – Carpobrotus spp. Semi-Natural Alliance Carpobrotus (edulis) Semi-Natural Association

**10c3.** *Cakile edentula* and/or *C. maritima* are strongly dominant along active beaches at the debris line.

*Cakile (edentula, maritima)* **Provisional Semi-Natural Alliance** *Cakile (edentula, maritima)* Provisional Semi-Natural Association

## Appendix D

### **Vegetation Descriptions**

See separate electronic file for the local Alliance and Association descriptions for Marin County.